MINUTES OF MEETING OF BOARD OF DIRECTORS AUGUST 20, 2020

THE STATE OF TEXAS	S
COUNTY OF HARRIS	8
HARRIS COUNTY MUNICIPAL UTILITY DISTRICT NO. 132	S

The Board of Directors (the "Board") of Harris County Municipal Utility District No. 132 (the "District") convened for its regular session on August 20, 2020 at 3:00 p.m. via videoconference and teleconference in compliance with guidelines promulgated by the Texas Attorney General for use during the COVID-19 statewide disaster in connection with the temporary suspension of certain provisions of the Open Meetings Laws approved by the Office of the Governor of Texas. The President conducted a roll call of the directors named below:

Tim Stine, President
Don House, Vice President
Jerrel Holder, Secretary
Michael Whitaker, Assistant Secretary
Gregg Mielke, Assistant Secretary

All directors were present. The President determined the following additional persons were present: Mr. Nick Bailey of BGE, Inc. ("BGE"), engineers for the District; Ms. Lina Loaiza of Bob Leared Interests, Tax Assessor and Collector for the District; Ms. Karrie Kay of Myrtle Cruz, Inc. ("MCI"), bookkeepers for the District; Mr. Allen Jenkins of Inframark ("Inframark"), operator of the District's facilities; Mr. Bob Thomas of ROW Management, LLC; and Ms. Kathleen Ellison and Ms. Jane Maher of Norton Rose Fulbright US LLP ("NRF"), attorneys for the District.

Pursuant to Section 551.054, Texas Gov't Code, as modified by the temporary suspension of certain provisions thereof, notice of the meeting was posted on the District's website within the time limits prescribed by law. A certificate of such posting is attached hereto as *Exhibit A*. The agenda packet was posted on the website as items became available in compliance with the guidelines issued by the Texas Attorney General.

Call to Order. The President called the meeting to order. He noted that the meeting was being held by videoconference and teleconference in accordance with federal, state and county directives to slow the spread of COVID-19 by avoiding meetings that bring people together. He said the notice of the meeting included a toll-free dial-in number for members of the public to call so they can hear the meeting and address the Board. He noted that the meeting was being recorded and a recording would be available upon public request. The President then set out guidelines for the conduct of the meeting. He asked each speaker to identify themselves before speaking. He then proceeded with the meeting business:

- 1. **Public Comments**. There were no public comments.
- 2. **Minutes.** Proposed minutes of the meeting of July 16, 2020, previously distributed to the Board, were presented for approval. Upon motion by Director House, seconded by Director Mielke, after full discussion and the question being put to the Board, the Board voted unanimously to approve the minutes of the meeting of July 16, 2020, as presented.

51161935.3

3. Review Tax Collector's Report and authorize payment of certain bills. The President recognized Ms. Loaiza, who presented the Tax Assessor and Collector's Report, previously distributed to the Board, a copy of which is attached hereto as *Exhibit B*. She reported that 98.5% of the District's 2019 taxes had been collected to date.

Upon motion by Director House, seconded by Director Mielke, after full discussion and the question being put to the Board, the Board voted unanimously to approve the Tax Assessor and Collector's Report and to authorize payment of check numbers 1579 through 1587 from the Tax Account to the persons, in the amounts, and for the purposes stated in the report.

- 4. Order Designating Officer to Calculate and Publish Tax Rate. The President stated that this item is deferred until the September meeting.
- 5. Review Bookkeeper's Report, authorize payment of bills and approve Investment Report. The President recognized Ms. Kay, who reviewed the Bookkeeper's Report as of July 16, 2020, the Investment Report, and the Deposit Collateral Report, previously distributed to the Board and attached as *Exhibit C*.

Ms. Kay reported that the Certificate of Deposit ("CD") at Texan Bank was renewed for a one-year term and that the CD at Allegiance Bank was renewed for a six-month term.

Upon motion by Director House, seconded by Director Mielke, after full discussion and the question being put to the Board, the Board voted unanimously to accept the Bookkeeper's Report and to authorize payment of check numbers 10818 through 10851 from the Operating Account to the persons, in the amounts, and for the purposes stated therein.

6. Adopt Resolution Reviewing Investment Policy, and accept related disclosures. The President recognized Ms. Ellison, who presented to the Board a Resolution Reviewing Investment Policy and Making Any Desirable Changes Thereto (the "Resolution"), a copy of which is attached hereto as Exhibit D.

Ms. Ellison stated that the District reviews its investment policy and updates the List of Authorized Brokers attached to the policy on an annual basis. Director Stine requested the District's investment policy be revised to remove item D under Exhibit 1, regarding the Yield Differential, which directed the bookkeeper to invest surplus funds in LOGIC rather than certificates of deposit if the rate differential is 0.30% or more.

Upon motion by Director Mielke, seconded by Director House, after full discussion and the question being put to the Board, the Board voted unanimously to approve the Resolution and to amend the investment policy as proposed.

7. Review Operations Report and authorize District maintenance and termination of delinquent account. The President recognized Mr. Jenkins, who reviewed the Operations Report for July 2020, a copy of which is attached as *Exhibit E*. He reported a 90.9% accountability for the period June 26, 2020 through July 25, 2020.

Mr. Jenkins reviewed the Major Maintenance Summary for July 2020.

Mr. Jenkins stated that a shipment of 256 five-eighths inch smart meters was shipped on July 24, 2020, and that there are 24 meters left in stock. He reported that Inframark has installed 1,621 smart meters as of August 12, 2020.

Mr. Jenkins reviewed the delinquent list. He reported that 105 letters were mailed, 39 delinquent tags were hung, and no accounts were disconnected for non-payment.

Mr. Jenkins requested authorization to turn one account over to Collections Unlimited of Texas in the total amount of \$35.80, and to write off two accounts totaling \$4.80.

Upon motion by Director House, seconded by Director Whitaker, after full discussion and the question being put to the Board, the Board voted unanimously to approve the Operations Report, to turn one account over to Collections Unlimited of Texas in the total amount of \$35.80 and to write off two accounts totaling \$4.80.

- 8. Review Engineer's Report, authorize necessary capital projects and authorize capacity commitments. The President recognized Mr. Bailey, who presented to and reviewed with the Board the Engineer's Report, a copy of which is attached hereto as *Exhibit F*.
- Mr. Bailey stated that the contractor for the Water Plant No. 2 HPT has addressed all the remaining punchlist items, including repairs to the brick fence. He stated that BGE is awaiting receipt of the final pay estimate.
- Mr. Bailey stated that for the Waterline Replacement, Phase I, the contractor, McKinney Construction, Inc. has finished all construction work other than isolating the old water line on Pine Echo at FM1960 in order to abandon it and remove an existing fire hydrant. He noted that the contractor is also making repairs to disturbed areas in preparation for the final inspection in the next few weeks. He presented Pay Estimate No. 6 in the amount of \$26,018.10 to McKinney Construction, Inc.
- Mr. Bailey stated that for the Waterline Replacement, Phase 2, BGE has received all agency review comments and that BGE is addressing the comments. He stated that BGE anticipates being ready to advertise for bids in the next month or two.
- Mr. Bailey stated that BGE has finished the design work on the Rehabilitation of Lift Station Nos. 2 and 3 and that BGE is starting to advertise the project for bid on Friday. He noted that the construction will include a new electrical control panel and wet well equipment at Lift Station No. 3, per Inframark's request.
- Mr. Bailey stated that BGE has combined their survey data on the private storm sewer system in front of The Overlook with the information provided by Magnaflow. He presented exhibits of the area, copies of which are attached hereto as *Exhibit G*.
- Mr. Bailey discussed a list of five areas for potential drainage improvements included in the report. The Board said they were waiting for the engineer to analyze these five areas and provide them with additional information.
- Mr. Bailey said he had been contacted by the owner of a small retail center 51161935.3

concerning changing the center from a master meter to individual meters. Discussion ensued and the Board determined that this was a landlord issue.

Upon motion by Director House, seconded by Director Mielke, after full discussion and the question being put to the Board, the Board voted unanimously to approve the Engineer's Report and approve Pay Estimate No. 6 in the amount of \$26,018.10 to McKinney Construction, Inc. for Waterline Replacement, Phase 1.

- 9. **Discuss letter to West Harris County Regional Water Authority re fee.** The President reviewed a letter to the West Harris County Regional Water Authority ("WHCRWA") from a director of Trail of the Lakes Municipal Utility District ("Trail of the Lakes MUD"), and a letter from the director of Trail of the Lakes MUD to the District regarding the WHCRWA fee increases, copies of which are attached hereto as *Exhibit H*. The President stated that the director is requesting the Board's participation in asking the WHCRWA to lower or suspend the current fee due to COVID-19. It was the consensus of the Board to authorize The President to respond to the director of the Trail of the Lakes MUD declining the request on the grounds of futility.
- 10. **Discuss and take action in connection with District communications and website.** The President reported that the website has been updated to include information regarding the census, the interconnects with Harris County Municipal Utility District No. 151 ("HCMUD No. 151"), and the Waterline Replacement Project, Phase 2. The President stated that the census information was included on the July water bills and requested that the census information also be included on the August water bills.
- 11. Consider FM 1960 Widening issues, including payment for easements and agreements with Texas Department of Transportation. The President recognized Mr. Bailey, who reported on the condemnation hearing for the OB Texas Properties easement. He noted that the settlement price per square foot was \$10. Mr. Thomas noted that the property owners have until August 24, 2020, to appeal the decision.

Mr. Baily stated that there are two additional easements currently with the Harris County Flood Control District ("HCFCD"). He also noted that BGE has not yet received the revised Standard Utility Agreement with the Texas Department of Transportation.

- 12. Executive session pursuant to Section 551.071, Texas Gov't Code, to confer with attorney re matters where the duty of the attorney to the Board requires confidentiality and re potential litigation. The Board did not convene in Executive Session.
 - 13. Convene in public session. No action was taken on this matter.
- 14. **Any necessary action regarding potential litigation.** No action was taken on this matter.
- 15. **Other director and consultant reports.** Director Holder reported on the recent Association of Water Board Directors conference.
- 16. Discuss meeting location and take appropriate action, and such other matters as may properly come before it. The President stated that Inframark is planning on

adding a building to the Atascocita Central Sewage Treatment Plant and that the building would have a meeting room that the District would have access to. The Board discussed the next meeting. It was the consensus of the Board to hold the September meeting via videoconference.

THERE BEING NO FURTHER BUSINESS TO COME BEFORE THE BOARD, the meeting was adjourned.

51161935.3

The above and foregoing minutes were passed and approved by the Board of Directors on September 17, 2020.

President, Board of Directors

ATTEST:

Secretary Board of Directors

(DISTRICT SEAL)



HARRIS COUNTY MUNICIPAL UTILITY DISTRICT NO. 132 NOTICE

In light of the Office of the Governor's statewide disaster declaration related to the spread of the COVID-19 virus, and the temporary suspension by the Texas Attorney General of certain provisions of the Texas Open Meetings Act to allow telephonic or videoconference meetings without requiring a physical meeting location open to the public, take notice that the Board of Directors of Harris County Municipal Utility District No. 132 will meet in regular session, via videoconference at 3:00 p.m. on Thursday, August 20, 2020. Meeting documents can be found at https://www.hcmud132.com/.

VIDEOCONFERENCE MEETING. You can join by computer or any smart device with the Zoom app. Join Zoom Meeting:


https://nortonrosefulbright.zoom.us/i/98696803069?pwd=R1A3ei8wWmNNcHBiSkJFK0dHd3dVUT09

If you decide not to use the Zoom app you can use the dial-in information below to connect by voice with any phone.

— DIAL IN INSTRUCTIONS: CALL TOLL FREE: 1-346-248-7799 MEETING ID: 986 9680 3069 PASSWORD: 071587

At such meeting, the Board will consider and act on the following matters:

- 1. Receive comments from the public (3 minutes maximum per person);
- 2. Approve minutes of meeting of July 16, 2020;
- 3. Approve Tax Assessor and Collector's Report and authorize payment of bills;
- 4. Order Designating Officer to Calculate and Publish Tax Rate;
- 5. Approve Bookkeeper's Report, authorize payment of bills, review investment report and any necessary changes;
- 6. Adopt Resolution Reviewing Investment Policy, and accept related disclosures;
- 7. Approve Operations Report and authorize District maintenance and termination of delinquent accounts;
- 8. Approve Engineer's Report, authorize necessary capital projects, and authorize capacity commitments;
- 9. Discuss letter to West Harris County Regional Water Authority re fee;
- 10. Discuss and take action in connection with District communications and website;
- 11. Consider FM 1960 Widening issues, including acquisition of easements and agreements with Texas Department of Transportation;
- 12. Executive session pursuant to Section 551.071, Texas Gov't Code, to confer with attorney re matters where the duty of the attorney to the Board requires confidentiality and re potential litigation;
- 13. Convene in public session;
- 14. Any necessary action regarding potential litigation;
- 15. Other director and consultant reports;
- 16. Discuss meeting location and time and take appropriate action, and such other matters as may properly come before it.



meeting covered by this Notice, the Board should determine that a closed or executive session of the Board should be held or is required in relation to any agenda item included in this Notice, then such closed or executive meeting or session, as authorized by the will be held by the Board at the date, hour, and place given in this Notice concerning any and all subjects for any and all purposes permitted by Sections 551.071-551.084 of the Texas Government Code and the Texas Open Meetings Act, including, but not limited enumes of an invitace consultation with the Board's attorney on any or all subjects or matters are hardourized by law.

Maher, Jane

From: The Texas Network <support@texasnetwork.com>

Sent: Friday, August 14, 2020 8:05 PM

To: Maher, Jane

Subject: RE: HCMUD No. 132 August Posting

Posted

https://www.hcmud132.com/meetings/index.html

--

Thank you!

The Texas Network support@texasnetwork.com https://texasnetwork.com

TEXT or FAX also available @ 281-445-3535

From: Maher, Jane <jane.maher@nortonrosefulbright.com>

Sent: Friday, August 14, 2020 8:44 AM

To: The Texas Network <support@texasnetwork.com>

Subject: HCMUD No. 132 August Posting

Hi Russ,

Please post the attached documents to the District's website and return the COP to me at your earliest convenience.

Thanks,

Jane Maher | Paralegal Norton Rose Fulbright US LLP 1301 McKinney, Suite 5100, Houston, Texas 77010-3095, United States Tel +1 713 651 5589 | Fax +1 713 651 5246 jane.maher@nortonrosefulbright.com

NORTON ROSE FULBRIGHT

Law around the world nortonrosefulbright.com

CONFIDENTIALITY NOTICE: This email, including any attachments, is confidential and may be privileged. If you are not the intended recipient please notify the sender immediately, and please delete it; you should not copy it or use it for any purpose or disclose its contents to any other person. Norton Rose Fulbright entities reserve the right to monitor all email communications through their networks.

Norton Rose Fulbright Australia, Norton Rose Fulbright LLP, Norton Rose Fulbright Canada LLP, Norton Rose Fulbright South Africa Inc and Norton Rose Fulbright US LLP are separate legal entities and all of them are members of Norton Rose Fulbright Verein, a Swiss verein. Norton Rose Fulbright Verein helps coordinate the activities of the members but does not itself provide legal services to clients. Details of each entity, with certain regulatory information, are available at nortonrosefulbright.com.

HARRIS COUNTY M.U.D. #132 TAX ASSESSOR/COLLECTOR'S REPORT

7/31/2020

Taxes Receivable: 8/31/2019 \$ 48,810.52

Reserve for Uncollectables (32,257.83)

Adjustments <u>1,603.66</u> \$ 18,156.35

Original 2019 Tax Levy \$ 490,789.25

Total Taxes Receivable \$ 588,836.99

Prior Years Taxes Collected \$ 3,961.33

2019 Taxes Collected (98.4%) ______562,108.22 _____566,069.55

Taxes Receivable at: 7/31/2020 \$ 22,767.44

2019 Receivables:

Debt Service

Maintenance 8,572.42

bob leared interests

11111 Katy Freeway, Suite 725 Phone: (713) 932-9011 Houston, Texas 77079-2197 Fax: (713) 932-1150

	1	Month of 7/2020	Fiscal to Date 6/01/2020 - 7/31/2020
Beginning Cash Balance	\$_	28,617.54	33,636.22
Receipts:			
Current & Prior Years Taxes Penalty & Interest Additional Collection Penalty Stale Dated Checks Bankruptcy Interest		1,125.44- 152.12 187.69	91.00- 455.27 279.10 157.37 5.81
Overpayments Refund - due to adjustments Rendition Penalty		26.05 1,996.80 6.45	26.05 3,212.26 6.63
TOTAL RECEIPTS	\$	1,243.67	4,051.49
Disbursements:			
CAD Quarterly Assessment Refund - due to adjustments Tax Assessor/Collector Fee Rendition Penalty CAD Portion		1,215.46 2,234.05	1,078.00 5,378.44 4,468.10 10.05
Postage Tax Certificates		124.49	356.61 30.00
Records Maintenance Copies Envelopes - May Del Stmts		30.00 125.25	30.00 125.25 54.30
Tax Lien Transfers Positive Pay		25.00 25.00	25.00 50.00
TOTAL DISBURSEMENTS	(\$	3,779.25)	(11,605.75)
CASH BALANCE AT: 7/31/2020	\$	26,081.96	26,081.96

Disbursements for month of August, 2020

Check@	Payee	Description	Amount
1579	PBFCM	Atty's Fees, Delq. collection	\$ 145.75
1580	Gil 7203 Texas LLC Et Al	Refund - due to adjustments	138.66
1581	Ruiz Jose R	Refund - due to adjustments	96.10
1582	Scott Rufus III & Derlyn W	Refund - due to adjustments	126.00
1583	Baquer Beatrice	Refund - due to adjustments	83.59
1584	Target Corporation	Refund - due to adjustments	1,550.61
1585	Gelco Fleet Trust	Refund - due to adjustments	1.14
1586	G And L Associates LLC	Refund - due to overpayments	24.44
1587	Bob Leared	Tax Assessor/Collector Fee	 2,530.00
TOTAL DIS	BURSEMENTS		\$ 4,696.29
Remaining	Cash Balance		\$ 21,385.67

Wells Fargo Bank, N.A.

HISTORICAL COLLECTIONS DATA

Year	Collections Month Of 7/2020	Adjustments To Collections 7/2020	Total Tax Collections at 7/31/2020	Total Taxes Receivable at 7/31/2020	Collection Percentage
2019	760.23	1,792.49-	562,108.22	8,572.42	98.498
2018	98.98	203.61-	531,078.25	1,618.68	99.696
2017	12.15	.70-	566,377.03	1,118.70	99.803
2016			567,721.69	1,086.64	99.809
2015			577,186.33	741.21	99.872
014			596,268.19	475.18	99.920
013			592,701.33	416.96	99.930
012			698,937.26	390.36	99.944
011			987,519.33	566.48	99.943
010			1,454,093.59	862.60	99.941
009			1,522,906.66	812.42	99.947
800			1,474,164.14	794.53	99.946
007			1,439,191.03	619.95	99.957
006			1,280,418.91	618.59	99.952
005			1,774,756.21	688.28	99.961
004			2,007,456.15	164.64	99.992
003			1,898,821.26	786.24	99.959
002			1,765,848.46	170.52	99.990
001			1,702,889.94	176.40	99.990
000			1,606,559.30	191.10	99.988
999			1,508,261.67	199.19	99.987
998			1,418,394.68	202.86	99.986
997			1,439,047.38	211.83	99.985
996			1,404,559.60	219.32	99.984
995			1,351,231.35	223.73	99.983
994			1,272,691.77	214.91	99.983
993			1,190,627.58	212.39	99.982
992			1,118,809.31	211.68	99.981
991			1,064,724.10	199.63	99.981
990			1,010,235.99		100.000
989			1,038,281.57		100.000
988			1,084,280.96		100.000
987			1,084,794.90		100.000
986			1,157,367.54		100.000
985			1,158,289.16		100.000
984			970,629.19		100.000

(Percentage of collections same period last year 99.059)

HISTORICAL TAX DATA

Year	Taxable Value	SR/CR	Tax Rate	Adjustments	Reserve for Uncollectibles	Adjusted Levy
2019 2018 2017 2016 2015 2014 2013 2012 2011 2010 2009 2008 2007 2006 2005 2004 2003 2002 2001 2000 1999 1998 1997 1996 1995 1994 1993 1992 1999 1989 1989	634,089,727 591,888,913 601,798,313 591,891,997 564,467,611 523,571,842 474,682,503 451,286,318 449,659,888 434,510,941 454,980,097 440,463,925 411,626,399 366,374,335 386,345,294 358,713,310 339,570,610 304,739,010 284,211,440 247,644,090 223,008,520 206,110,430 199,883,920 188,360,160 177,642,980 174,220,060 165,026,400 155,553,340 157,642,980 174,220,060 165,026,400 155,659,125 159,958,894 155,029,730	11 / 11 22 / 22 33 / 33 44 / 44 45 / 45 51 / 51 63 / 63 56 / 56 78 / 78 01 / 51 02 / 67 01 / 10 01 / 82 01 / 73 01 / 39 04 / 35 07 / 35 16 / 39 15 / 39 15 / 39 15 / 30 11 / 34 32 / 32 00 / 00 00 / 00 16 / 16 18 / 18	.090000 .090000 .094300 .094300 .102400 .114000 .155000 .220000 .335000 .335000 .335000 .350000 .560000 .560000 .650000 .677500 .720520 .746000 .720520 .746000 .720520 .746000 .720520 .746000 .720520 .746000 .720520 .746000 .720000 .720000 .650000	79,891.39 36,327.27 21,597.80 24,007.48 50,466.59 68,403.31 44,328.86 40,300.52 131,465.45 114,475.12 132,656.05 165,583.65 137,381.75 186,042.05 149,733.52 196,911.56 257,924.17 238,424.45 137,823.36 137,047.67 157,458.98 111,262 68,339.32 99,171.01 66,551.99 18,255.63 1,074.65 197.21 199.63	3.24 87.18 128.55 236.02 166.29 1,166.21 655.83 464.49 595.67 882.02 1,273.32 1,744.16 1,173.77 1,987.94 1,467.17 2,202.30 2,936.99 2,457.95 3,564.55 944.39 387.62 408.58 634.49 1,261.79 962.10 1,608.93 1,547.84 952.63 306.60	570,680.64 532,696.93 567,495.73 568,808.33 577,927.54 596,743.37 593,118.29 699,327.62 988,085.81 1,454,956.19 1,523,719.08 1,474,958.67 1,439,810.98 1,281,037.50 1,775,444.49 2,007,620.79 1,899,607.50 1,766,018.98 1,703,066.34 1,606,750.40 1,508,460.86 1,418,597.54 1,439,259.21 1,404,778.92 1,351,455.08 1,272,906.68 1,190,839.97 1,119,020.99 1,064,923.73 1,010,235.99 1,038,281.57 1,084,280.96
1987 1986 1985 1984	155,113,920 165,338,220 165,469,880 138,661,313	00 / 00 00 / 00 00 / 00 00 / 00	.70000 .70000 .70000 .70000	953.33-	49.21	1,084,794.90 1,157,367.54 1,158,289.16 970,629.19

TAX RATE COMPONENTS

Year	Debt Service Rate	Debt Service Levy	Maintenance Rate	Maintenance Levy
2019 2018 2017 2016 2015 2014 2013 2012 2011 2010 2009 2008 2007 2006 2005 2004 2003 2002 2001 2009 1998 1997 1996 1999 1999 1999 1999 1999 1999	.009100 .009600 .009600 .015900 .027500 .030000 .125000 .240000 .240000 .240000 .250000 .360000 .400000 .400000 .510000 .610000 .637500 .650000 .680000 .727000 .697000 .697000 .690000 .690000 .620000	54,763.62 56,821.62 89,736.77 143,951.27 142,348.39 270,707.48 561,412.37 1,042,356.66 1,091,619.62 1,056,686.79 1,028,436.39 915,026.77 1,389,478.30 1,434,014.82 1,356,862.47 1,217,944.17 1,447,606.39 1,507,873.39 1,419,400.43 1,336,360.02 1,358,319.30 1,336,987.94 1,213,701.75 1,137,430.20 1,072,395.08 1,017,872.63 963,609.76 990,360.93	.090000 .090000 .090000 .085200 .086500 .086500 .095000 .095000 .095000 .095000 .095000 .100000 .100000 .100000 .160000 .160000 .160000 .160000 .040000 .040000 .040000 .040000 .034000 .032400 .032400 .030000 .030000 .030000	570,680.64 532,696.93 512,732.11 511,986.71 488,190.77 452,792.10 450,769.90 428,620.14 426,673.44 412,599.53 432,099.46 418,271.88 411,374.59 366,010.73 385,966.19 573,605.97 542,745.03 548,074.81 255,459.95 98,877.01 89,060.43 82,237.52 80,939.91 67,790.98 60,380.45 59,204.93 53,409.77 46,625.91 47,051.10 46,626.23 47,920.64
1990	.620000	963,609.76	.030000	46,626.23

Notes:

- \$1996.80 REPORTED AS TAXES COLLECTED ON PREVIOUS REPORTS.

 TRANSFERRED TO REFUND OF ADJUSTMENTS DUE TO CAD

 C/R #33, 22, 11. VARIOUS ACCOUNTS.

 2017 .70 2019 1792.49

 2018 203.61
- \$.70 ADJUSTMENT REFUND TO BE ISSUED UPON TAXPAYER REQUEST. 9900-227-5150
- \$ 1.61 OVERPAYMENT TO BE REFUNDED UPON TAXPAYER REQUEST. 0301-001-0550

Tax Exemptions:	2019	2018	2017
Homestead	.200	.200	.200
Over 65	40,000	40,000	40,000
Disabled	100,000	40,000	40,000

Last Bond Premium Paid:

Payee	Date of Check	Amount
McDonald & Wessendorff	1/14/2020	400.00
1/24/2020 - 1/24/2021		

Adjustment Summary:	2019	
10/2019	/ CORR 002	66,978.34
11/2019	/ CORR 003	11,412.24
12/2019	/ CORR 004	3,113.62
1/2020	/ CORR 005	3,641.92
2/2020	/ CORR 006	2,909.41
3/2020	/ CORR 007	337.29-
4/2020	/ CORR 008	1,449.09-
5/2020	/ CORR 009	3,627.83-
6/2020	/ CORR 010	957.44-
7/2020	/ CORR 011	1,792.49-
TOTAL		79,891.39

HARRIS COUNTY M.U.D. #132 Homestead Payment Plans

			Last	Last	
		Tax	Payment	Payment	Balance
<u>Accoun</u>	t no.	<u>Year</u>	<u>Amount</u>	<u>Date</u>	<u>Due</u>
*Total	Count 0				

(I) - BLI Contract (A) - Delinquent Attorney Contract

Standard Payment Plans

		Last	Last	
	Tax	Payment	Payment	Balance
Account no.	<u>Year</u>	<u>Amount</u>	<u>Date</u>	<u>Due</u>

*Total Count 0

Summary for Cash Report of August 20, 2020

	Debt Service Fund	Capital Projects Fund	General Operating Fund
PREVIOUS CASH BALANCE		0.00	150,049.61
CASH RECEIPTS			557,089.73
INTEREST		0.00	58.05
TRANSFERS		0.00	0.00
DISBURSEMENTS	0.00	0.00	(574,158.36)
ENDING CASH BALANCE	0.00	0.00	133,039.03
PREVIOUS INVESTMENTS	0.00	0.00	8,849,534.65
DEPOSITS	0.00	0.00	0.00
INTEREST	0.00	0.00	2,464.97
TRANSFERS	0.00	0.00	(230,014.83)
ENDING INVESTMENTS	0.00	0.00	8,621,984.79
CURRENT BALANCE	0.00	0.00	8,755,023.82
	Customer Deposits		190,083.38
	Operating Reserve		2,000,000.00
•	Capital Projects Reserve	Э	4,500,000.00
	Debt Service Reserve	=	0.00
	Net Funds Available	=	2,064,940.44



Myrtle Cruz, Inc.

3401 Louisiana St, STE 400 .Houston, Tx 77002-9552 . (713)759-1368 . fax 759-1264 . email first_last@mcruz.com

HARRIS CO. MUD # 132

Cash Report for Meeting of August 20th, 2020

GENERAL	OPERATING	FUND	(1620P)	:	BBVA	BANK	XXX3314	C	Ĺ

GENERAL OPERATING FUND (1620P) : BBVA BANK XXX3314 (:	
Previous cash balance, July 16th, 2020	150,049.61
plus: 1150: water & sewer revenue. plus: 2161: customer meter deposits. plus: 4202: inspection fees	1,025.00 2,450.00 87,706.80 58.05 122,005.57
Total Deposits :	557,147.78
less: 07/02 dep ret	161.70 106.00 18.00 424.50 53.70
less checks completed at or after last meeting: 10814 West Harris County Regional Water Authority 6/2-7/1 10815 Centerpoint Energy; 5 locations 6/19-7/22 6352 7603 Kings River 25.13 6352 19441 WLake Houst 33.73 6352 21305 Atascocita 22.44 6352 8502 Rebawood 38.04 6352 8411 FM1960 31.26	112,486.40 150.60
10816 Hudson Energy; 5 acts 6/22-7/22	10,250.37
10818 Chris Collins-Harris County Clerk; waterline easement	7,340.00
Beginning cash balance, August 20th, 2020	576,206.12
less checks to be presented at this meeting: 10819 Tim Stine; 07/16,7/21 director fees/expenses 6310 regular meeting 150.00 6310 AJOB mtg 07/21 150.00 6514 payroll taxes 22.95- 6354 travel exp 7/7 32.20 7395 reimb FedEx costs 31.55	
10820 Don House; 07/16 director fees/expenses	138.53
10821 Jerrel Holder; 07/16, AWBD director fees/expenses	415.57
10822 Michael Whitaker; 07/16 director fees/expenses	170.73
10823 Gregg Mielke; 07/16 director fees/expenses	138.53

HARRIS CO. MUD # 132

Cash Report for Meeting of August 20th, 2020 Page: 2	
6310 director fees 150.00 6514 payroll taxes 11.47-	
10824 Norton Rose Fulbright US LLP; 9495216687/9495216618 thru7/31	
10825 Myrtle Cruz, Inc.; Jul 2020 bookkeeping/exp	2,223.72
10825 Myrtle Cruz, Inc.; Jul 2020 bookkeeping/exp	15,211.30
6235 r&m-lift station1 1,544.60 6235 r&m-lift stations 1,793.22 6235 r&m - sewer 1,851.84 6135 r&m - water 23,407.25 6135 r&m - water plant 3,623.98 6275 inspections 300.00 6342 chemicals WP 6,241.90 6324 laboratory fees 365.73 6332 administrative 24.47 6235 AMR Meter replcmn 44,509.90	03,002.03
10828 Atascocita Joint Operations Board; Aug Sch B & C	
10829 BGE Inc; 6200509/7200382/383/543/544/551/552/557/1089 6322 7200557 gen eng f 10,603.79 6322 7200543 wtrln rpl 6,164.69 6322 7200544 wP2hydtnk 1,237.04 6322 7200552 wtrlnrpl2 6,475.00 6322 7201089RehabLs2/3 2,400.00 6322 7201089RehabLs2/3 2,400.00 6322 7200382 1960 UTre 17,500.00 6322 7200383 1960 UTreloc 5,308.56 6322 6200686 wP2 part 1,036.83 6322 6200509RehabLs2/3 4,320.00	
10830 Accurate Utility Supply Inc; Inv160845/161033/1282 ram mtrs. 6335 128 meters 37,760.00 6335 256 meters 75,520.00	
10831 Stuckey's LLC; inv 2036	2,063.00 7,401.75 26,018.10 7,700.00 815.40 553.62 4,575.00 179.00
10839 Gateway Printing; inv 50052270 check printing	82.95 14,000.00 17.72 25.00
10843 Anolda Jones; dep ref	65.00 19.00
10845 John Galinski; dep ref	39.00
10846 Olivia/H.Sal Khan; dep ref	19.00
10847 Richard Palmer; dep ref	9.40

HARRIS CO. MUD # 132

Cash Report for Meeting of August 20th, 2020 Page: 3	
10848 Jessica Brassington; ovrpymt ref	64.88
previous cash balance 150,049.61 07/01-07/31 15 receipts 557,147.78 33 current checks < 443,167.09 > other disbursements < 130,991.27 > ending cash balance	
TIME DEPOSIT INVESTMENTS: Texas Exchange Bank; 8/26/19 due 2/24/20 @2.26%. Central Bank; 09/04/19 due 09/04/20 @2.10%. Austin Capital was Libertad; 9/9/19 due 9/9/20 @2.05%. Allegiance Bank; 7/10/20 due 1/08/21 @.50% Spirit of Texas; 2/20/20 due 2/20/2021 @1.80. Veritex Bank; 2/20/2020 due 2/20/2021 @1.80% Wallis State Bank; 3/8/20 due 3/8/21 @1.1%. Texan Bank; 7/8/20 due 7/8/21 @ .65%	246,072.27 240,000.00 240,000.00 245,454.41 240,000.00 240,000.00 246,824.57 240,000.00
DEMAND DEPOSIT INVESTMENTS: BBVA Bank; MMS xxxxx0486	187,527.66 6,496,105.88
previous balance 6,723,655.74 trfto OPCK notMMS 230,000.00- 07/31 interest 2,450.14	0,430,103.00
previous investments 8,849,534.65	8,621,984.79
GENERAL OPERATING FUNDS AVAILABLE August 20th, 2020	\$8,755,023.82

Operating Budget for Fiscal Year Ending 5/31/2021 Comparison as of 8/20/2020

Recap of Revenues and Expenditures

August 20, 2020 report

July 2020

	Jui	y 2020				2 months	
	Cur	rent Period		Annual	Fiscal `	Year-to-Date	
REVENUES	Actual	Budget	Variance	Budget	Actual	Budget	Variance
REVENUES	Actual	Duaget	Variance	Daaget	7.01441	Daagot	Variation
Operating Revenue	322,564.83	344,000	(21,435)	4,320,000	683,029.67	677,000	6,030
Water Revenue	57,188.03	70,000	(12,812)	700,000	115,371.02	130,000	(14,629)
Sewer Revenue	51,287.43	55,000	(3,713)	650,000	104,291.22	110,000	(5,709)
Surface Water Conversion	87,706.80	110,500	(22,793)	990,000	175,127.23	198,500	(23,373)
Shared LS(#1)	4,377.00	6,500	(2,123)	78,000	18,444.98	13,000	5,445
Penalty & Interest	0.00	0	ó	40,000	98.54	0	99
Maintenance Taxes	0.00	0	0	545,000	0.00	0	0
Strategic Partnership Rev	122,005.57	102,000	20,006	1,317,000	269,696.68	225,500	44,197
Miscellaneous	0.00	. 0	0	0	0.00	0	0
Non-Operating Revenue	4,973.02	9,500	(4,527)	111,000	23,223.16	19,000	4,223
Taps & Inspections	2,450.00	2,500	(50)	30,000	4,712.74	5,000	(287)
Interest Income	2,523.02	7,000	(4,477)	81,000	18,510.42	14,000	4,510
Miscellaneous	0.00	0	<u> </u>	0	0.00	0	0
TOTAL REVENUES	327,537.85	353,500	(25,962)	4,431,000	706,252.83	696,000	10,253
	Cur	rent Period		Annual	Fiscal	Year-to-Date	:
EXPENDITURES	Actual	Budget	Variance	Budget	Actual	Budget	Variance
Operating	250,749.11	527,694	276,945	3,302,949	518,741.25	1,223,853	71,112
District Management	918.16	1,615	697	62,551	1,991.87	3,195	1,203
District Consultants	42,802.62	40,005	(2,798)	347,560	71,357.43	67,510	(3,847)
District Operations	207,028.33	262,974	55,946	2,892,838	445,391.95	519,148	73,756
Non-Operating	321,954.18	223,100	(98,854)	3,245,814	641,372.96	634,000	(7,373)
TOTAL EXPENDITURES	572,703.29	527,694	(45,009)	6,548,763	1,160,114.21	1,223,853	63,739
SURPLUS OR (DEFICIT)	(245,165.44)	(174,194)	(70,971)	(2,117,763)	(453,861.38)	(527,853)	73,992
Net Operating Income	71,815.72	(183,694)	255,510	1,017,051	164,288.42	(546,853)	77,141
Net Non-Operating Income	(316,981.16)	(213,600)	(103,381)	(3,134,814)	(618,149.80)	(615,000)	(3,150)
		0	indicates an unfa	vorable variance			
Beginning Balance	8,999,584.26				9,207,047.20		
Net Surplus or (Deficit)	(245,165.44)				(453,861.38)		
Deposits Received	1,025.00				2,896.00		
•					(1,058.00)		
Deposits Refunded	(420.00)						
Annual Escheat Funds	0.00				0.00		
Correct fees/exp to 2020	0.00				0.00		
Ending Balance	8,755,023.82				8,755,023.82		
Cash Report Balance	8,755,023.82						
Customer Deposits	190,083.38				0.00		
Operating Reserve	2,000,000.00						
Capital Projects Reserve	4,500,000.00						
Debt Service Reserve	0.00						
2021 0011100 11000110							
Net Funds Available	2,064,940.44						

HARRIS COUNTY M.U.D. # 132
Operating Budget for Fiscal Year Ending 5/31/2021
Comparison as of 8/20/2020
Breakout of Expenditures

						2 months	
	Cu	rrent Period		Annual		Fiscal `	Year-to-Date
	Actual	Budget	Variance	Budget	Actual	Budget	Variance
EXPENDITURES	,,,,,,,,,,,,,,,,,,,,,,,,,,,,,,,,,,,,,,,						
DISTRICT MANAGEMENT	918.16	1,615.00	697	62,551	1,991.87	3,195	1,203
Director Fees	1,200.00	1,500.00	300	17,250	2,550.00	3,300	750
Payroll Tax	-91.79	115.00	207	1,621	-223.08	(105)	118
Election Expense	0.00	0.00	0	0	0.00	Ó	0
Travel Expenses/Registration	-190.05	0.00	190	8,000	-335.05	0	335
Membership Dues	0,00	0.00	0	680	0.00	0	0
Insurance & Bonds	0.00	0.00	0	35,000	0.00	0	0
DISTRICT CONSULTANTS	42,802.62	40,005.00	(2,798)	347,560	71,357.43	67,510	(3,847)
Legal Fees	5,061.86	7,070.00	2,008	84,840	8,924.97	14,140	5,215
Auditing Fees	14,000.00	12,500.00	(1,500)	17,500	14,000.00	12,500	(1,500)
Engineering - General	10,603.79	7,000.00	(3,604)	84,000	21,701.14	14,000	(7,701)
Financial Advisor Fees	0.00	0.00	0	0	0.00	0	0
Accounting Fees	1,935.00	1,935.00	0	23,220	3,870.00	3,870	0
Operator Constant	11,201.97	11,500.00	298	138,000	22,861.32	23,000.00	139
Operator Fees - General	11,201.97	11,500.00	298	138,000 0	22,861.32	23,000 0	139
Operator Fees - Special	0.00	0.00	0	U	0.00	U	0
DISTRICT OPERATIONS	207,028.33	262,974.00	55,946	2,892,838	445,391.95	519,148	73,756
Repairs and Maintenance	32,220.89	80,000.00	47,779	960,000	110,821.37	160,000	49,179
R&M - Water Plant	3,623.98	15,000.00	11,376	180,000	9,587.46	30,000	20,413
R&M - Water Distribution	23,407.25	25,000.00	1,593	300,000	57,057.31	50,000	(7,057)
R&M - Sanitary Wastewater Collection	5,189.66	30,000.00	24,810	360,000	44,176.60	60,000	15,823
R&M - Storm Water Collection General	0.00	10,000.00	10,000	120,000	0.00	20,000	20,000
R&M - General	0.00	0.00	0	0	0.00	0	. 0
Atascocita Central Plant	37,442.12	37,324.00	(118)	462,888	73,901.32	74,648	747
Purchased Sewer Service "B"	19,692.04	19,679.00	(13)	236,148	39,384.08	39,358	(26)
Purchased Sewer Service "C"	17,750.08	17,645.00	(105)	211,740	34,517.24	35,290	773
Major Repairs / Adjustments	0.00	0.00	0	15,000	0.00	0	0
Shared Lift Stations LS 3,4	1,369.02	1,500.00	131	18,000	1,369.02	3,000	1,631
Bulk Water Purchased (HC153)	0.00	0.00	0	0 4,800	0.00 806.83	0	0
Laboratory Fees Chemicals	365.73 6,241.90	400.00 3,000.00	34	36,000	6,241.90	800 6,000	(7)
Permits & Assessments	0.00	0.00	(3,242) 0	13,400	0.00	0,000	· (242) 0
WHCRWA	112,486.40	119,500.00	7,014	1,163,000	210,438.40	231,500	21,062
Utilities	10,400.97	10,000.00	7,014 (401)	101,000	19,775.69	20,700	924
Office Expense, Postage	4,438.30	4,500.00	62	54,000	8,501.42	9,000	499
District Communications	0.00	250.00	250	1,750	-228.00	500	728
Drainage Channel Maintenenace(Stuckey)	2,063.00	6,500.00	4,437	78,000	13,764.00	13,000	(764)
Miscellaneous	0.00	0.00	0	0	0.00	0	0
NON-OPERATING	321,954.18	223,100	(44,537)	3,245,814	641,373	634,000	(7,373)
Cost of Taps and Inspections	300.00	1,500.00	1,200	19,000	2,071.96	4,000	1,928
Major Projects	235,352.25	174,000.00	16,580	2,764,214	467,094.55	524,000	(233)
132-151 Interconnects	0.00	0.00	0	0	1,682.75	0	(1,683)
WP#2 West Discharge Line	0.00	0.00	0	0	0.00	0	0
WP#2 HPT Addition	0.00	0.00	0	0	0.00	0	0
Waterline Replacement Ph. 1	33,419.85	50,000.00	16,580	160,000	128,550.40	130,000	1,450
Waterline Replacement Ph. 2	0.00	0.00	0	1,150,000	0.00	0	0
Lift Station Nos. 2 & 3 Rehab	0.00	0.00	0	320,000	0.00	0	0
WP#2 Partial Replat	0.00	0.00	0	0	0.00	0	0
FM 1960 Utility Relocation	19,615.00	4,000.00	(15,615)	472,270	19,615.00	154,000	134,385
Smart Meters	182,317.40	120,000.00	(62,317)	661,944	317,246.40	240,000	(77,246)
Engineering on Major Projects	86,301.93	47,600.00	2,158	462,600	172,206.45	106,000	(66,206)
132-151 Interconnects	0.00	0.00	0	0	0.00	0	0
WP#2 West Discharge Line	0.00	0.00	0	0	0.00	0	(2,028)
WP#2 HPT Addition	1,237.04	0.00	(1,237)		2,927.59 17,543.29	20,000	(2,928)
Waterline Replacement Ph. 1	6,164.69 6,475.00	10,000.00 22,000.00	3,835	30,000 179,000	55,185.00	20,000 47,000	2,457
Waterline Replacement Ph. 2 Lift Station Nos. 2 & 3 Rehab	6,720.00	9,600.00	15,525 2,880	58,600	6,720.00	24,000	(8,185) 17,280
WP#2 Partial Replat	1,036.83	9,000.00	(1,037)	3,000	3,002.40	3,000	17,280
FM 1960 Utility Relocation	22,808.56	5,000.00	(1,037)	180,000	26,828.83	10,000	(2) (16,829)
Legal-FM 1960 Utility Reloc	41,859.81	1,000.00	(17,809)	12,000	59,999.34	2,000	(10,829)
TOTAL EXPENDITURES	572,703.29	527,694.00	9,308	6,548,763	1,160,114.21	1,223,853	63,739

HARRIS COUNTY M.U.D. # 132 Total Actuals for year end 5/31/2021 Recap of Revenues and Expenditures

REVENUES	Actuals	Actuals	Actuals	Actuals	Actuals	Actuals	Actuals	Actuals	Actuals	Actuals	Actuals	Forecast	Total
	June	July	August	September	October	November	December	January	February	March	April	May	Actuals
Operating Revenue	360,465	322,565	0	0 ·	0	0	00	0	0	0	0	0	683,030
Water Revenue	58,183	57,188	0	0	0	0	0	0	0	0	0	0	115,371
Sewer Revenue	53,004	51,287	0	0	0	0	0	0	0	0	0	0	104,291
Surface Water Conversion	87,420	87,707	0	0	0	0	0	0	0	0	0	0	175,127
Shared Lift Station (#1)	14,068	4,377	0	0	0	0	0	0	0	0	0	0	18,445
Penalty & Interest	99	0	0	0	0	0	0	0	0	0 0	0	0	99 0
Maintenance Taxes	0	0	0	0	0	0	0	. 0	0	0	J	0 0	269,697
Strategic Partnership Rev	147,691	122,006	0	0	0	0	0	0	0 0	0	0	0	269,697 0
Miscellaneous	0	0	0	0	0	0	0	0	U	U	U	U	U
Non-Operating Revenue	18,250	4,973	0	0	0	0	0	0	0	0	0	0	23,223
Taps & Inspections	2,263	2,450	0	0	0	0	0	0	0	0	0	0	4,713
Interest Income	15,987	2,523.02	0	0	0	0	0	0	0	0	0	0	18,510
Miscellaneous	00	0	0	0	0	0	0	0	0	0	00	0	10
TOTAL REVENUES	378,715	327,538	0	0	0	0	0	0	0	0	0	0	l 706,253
TOTAL REVENUES	587,411	572,703	0	0	0	0	0	0	0	0	0	0	1,160,114
TOTAL EXPENDITURES	507,411	5/2,/05	U	U	U	U	O	O	v	· ·	J	Ü	1,100,111
Beginning Balance	9,207,047	8,999,584	8,755,024	8,755,024	8,755,024	8,755,024	8,755,024	8,755,024	8,755,024	8,755,024	8,755,024	8,755,024	9,207,047
SURPLUS OR (DEFICIT)	(208,696)	(245,165)	0	0	0	0	0	0	0	0	0	0	(453,861)
Deposits Received	1,871	1,025	0	0	0	0	0	0	0	0	0	0	2,896
Deposits Refunded	-638	-420	0	0	0	0	0	0	0	0	0	0	-1,058
Annual Escheat Funds	0	0	0	n	0	0	0	0	0	0	0	0	0
Correct fees/exp to 2020	0	o	0	0	0	0	0	0	0	0	0	0	0
FM 1960 Utility Relocation Escrow	v	0	0	0	0	0	n	0	0	0	0	0	0
Ending Cash Report Balance	8,999,584	8,755,024	8,755,024	8,755,024	8,755,024	8,755,024	8,755,024	8,755,024	8,755,024	8,755,024	8,755,024	8,755,024	8,755,024
Ending Cash Nepolt Balance	0,333,304	0,700,024	0,700,024	0,700,024	0,700,02.1	0,700,02.1	0,700,021	0,100,021	0,. 00,02.	0,, 00,00	-,,	-,,	.,,.
Cash Report Balance	8,999,584	8,755,024	8,755,024	8,755,024	8,755,024	8,755,024	8,755,024	8,755,024	8,755,024	8,755,024	8,755,024	8,755,024	8,755,024
Customer Deposits On File	190,083	190,083	190,083	190,083	190,083	190,083	190,083	190,083	190,083	190,083	190,083	190,083	190,083
Operating Reserve	2,000,000	2,000,000	2,000,000	2,000,000	2,000,000	2,000,000	2,000,000	2,000,000	2,000,000	2,000,000	2,000,000	2,000,000	2,000,000
Capital Projects Reserve	4,500,000	4,500,000	4,500,000	4,500,000	4,500,000	4,500,000	4,500,000	4,500,000	4,500,000	4,500,000	4,500,000	4,500,000	4,500,000
Debt Service Reserve	0	0	0	0	0	0	0	0		0	0	0	0
Net Funds Available	2,309,501	2,064,941	2,064,941	2,064,941	2,064,941	2,064,941	2,064,941	2,064,941	2,064,941	2,064,941	2,064,941	2,064,941	2,064,941
Not I unus Avallable	2,000,001	2,007,071	2,007,071	2,007,071	2,004,041	2,007,071	2,007,071	2,004,041	_,001,011	_,,,	_,,	-1	, .,

HARRIS COUNTY M.U.D. # 132 Total Actuals for year end 5/31/2021 Breakout of Expenditures

DETRICT LAMAGEMENT		Actuals	Actuals	Actuals	Actuals	Actuals	Actuals	Actuals	Actuals	Actuals	Actuals	Forecast	Forecast	Total
District CAMALGEMENT 10/7 918	EXPENDITURES					October	November	December	January	February	March	April	May	Actuals
Discrept Fees								0	-	ō	0	0	0	
Payor Tax			1,200	0	0	0	0	0	0	0	0	0		
Election Expenses Timos libergenese	Payroll Tax	(131)	(92)	0	0	0	0	0	-	0	-	-		
Membership Dusc.		0	0							-		-		-
DISTRICT CORSULTANTS ### 2845 ###	Travel Expenses/Registration	(145)	(190)	-	-	-			_					
DSTRICT CONSULTANTS		_					_			-				
Legal Fees	Insurance & Bonds	0	0	0	0	0	0	0	0	O	U	Ü	U	U
Legal Fees		00.055	40.000					0	0		0	n	0	71 357
Augling Fees														
Engineering Feas		•								-	_			
Financial Advisior Fees		-			-									
Accounting Frees 1,935 1,935 0 0 0 0 0 0 0 0 0			•					_	ō	ō	0	0	0	
Operator Fees - General 11,859 11,202 0 0 0 0 0 0 0 0 0 0 0 22,861 Operator Fees - Special 0 0 0 0 0 0 0 0 0 0 0 0 0 0 0 0 22,861 Operator Fees - Special 0 0 0 0 0 0 0 0 0 0 0 0 0 0 0 0 0 0 0			•	_		-	ő	_		0	0	0	0	3,870
Operator Fees - Secretar 11,055	<u> </u>					ō	0	0	0	0	0	0	0	22,861
Operator Feas: Special 0				0	0	0	0	0	0	0	0	0	0	22,861
DISTRICT OPERATIONS 238,364 207,028 0 0 0 0 0 0 0 0 0				0	0	0	0	0	0	0	0	0	0	0
Regulats and Mainfernance 78,800 32,221 0 0 0 0 0 0 0 0 0 0 0 1,10,821 RAW - Water Plaint 5,983 3,344 0 0 0 0 0 0 0 0 0 0 0 0 0 0 0 9,57,67 RAW - Water Distribution 33,950 23,407 0 0 0 0 0 0 0 0 0 0 0 0 0 0 0 0 75,657 RAW - Water Collection 33,950 23,407 0 0 0 0 0 0 0 0 0 0 0 0 0 0 0 0 0 0														
RAM - Water Distribution	DISTRICT OPERATIONS	238,364	207,028	0	0	0								
R&M - Walter Distribution 33,850 23,467 0 0 0 0 0 0 0 0 0 0 0 0 7,7657 R&M - Walter Collection 38,987 5,190 0 0 0 0 0 0 0 0 0 0 0 0 0 0 0 0 0 0										-	-			
R2M Westewater Collection										-		_		
R&M Storm Water Collection 0 0 0 0 0 0 0 0 0 0 0 0 0 0 0 0 0 0 0						_	•	-	_	_				
R&M - General Alascocia Central Plant Alascocia Central Central Alascocia Alasco							Ū		_	-				
Absociatio Central Plant		•	•	_			-		-	J	_	_		
Purchased Sewer Service "B" 19,892 19,992 0 0 0 0 0 0 0 0 0 0 0 0 334,344 Purchased Sewer Service "C" 16,767 17,750 0 0 0 0 0 0 0 0 0 0 0 0 0 0 0 0 34,517 Major Repairs / Adjustments 0 1,369 0 0 0 0 0 0 0 0 0 0 0 0 0 0 0 0 0 0 0		•	•		-	-		_	-	_	-	•		J
Purchased Saver Service "C" 16,767 17,750 0 0 0 0 0 0 0 0 0 0 0 0 34,517 Major Repairs / Augustments 0 0 1,389 0 0 0 0 0 0 0 0 0 0 0 0 0 0 0 0 0 0 0					-	_	•	_		-	_	-		
Major Repairs Adjustments				_	-	_	•	_		-		Ô		
Shared Lift Stations Operations 0 1,389 0 0 0 0 0 0 0 0 0 0 0 0 0 1,189 Bulk Water Purchased 0 0 0 0 0 0 0 0 0 0 0 0 0 0 0 0 0 0 0				_	_	-	•	-	_	-				
Bulk Water Purchased 0 0 0 0 0 0 0 0 0 0 0 0 0 0 0 0 0 0 0			•			-	ő	-	ŏ	ō	0	ō		1,369
Laboratory Fees				-					0	0	0	0	0	
Chemicals 0 6,242 0 0 0 0 0 0 0 0 0 0 0 0 0 0 0 5,242 Permits & Assessments 0 0 0 0 0 0 0 0 0 0 0 0 0 0 0 0 0 0 0		441	366			0	0	0	0	0	0	0	0	807
Permits & Assessments						0	0	0	0	0	0	_		
Utilities 9,375 10,407 0 0 0 0 0 0 0 0 0 0 0 0 13,776 Office Expense, Postage 4,063 4,438 0 0 0 0 0 0 0 0 0 0 0 0 0 0 0 0 0 0 228 Distinct Communications (228) 0 0 0 0 0 0 0 0 0 0 0 0 0 0 0 0 0 0 0		0	0	0	0	-	-	_	-	-				*
Office Expense, Postage	WHCRWA	97,952	112,486	0	0		_	-	_			-		
District Communications (228) 0 0 0 0 0 0 0 0 0	Utilities	9,375				-	_		-	ū	_			
Drainage Channel Mainteneace Miscellaneous*	Office Expense, Postage		4,438	-	_	-	_		-	-		_		
Miscellaneous* 0 0 0 0 0 0 0 0 0 0 0 0 0 0 0 0 0 0 0			-			_	_		•		-	-		
NON-OPERATING 319,419 321,954 0 0 0 0 0 0 0 0 0				-		_				•				
NON-OPERATING 319,419 321,954 0 0 0 0 0 0 0 0 0 0 0 0 0 0 0 0 0 0 0	Miscellaneous*	0	0	0	0	. 0	0	O	U	U	U	U	U	
Cost of Taps and Inspections 1,772 300 0 0 0 0 0 0 0 0 0 0 0 0 0 0 0 0 0	NOW OPERATING	240 440	224 254			0		0	n	0	n	n	n	_
Major Repairs 231,742 235,352 0 0 0 0 0 0 0 0 0 0 0 0 0 0 0 0 0 0 0														
132-151 Interconnects									-		-			
WP#2 West Discharge Line				-							_			
WP#Z HPT Addition 0			•						0		0	0		
Waterline Replacement Ph. 1 95,131 33,420 0		-	ō			0	0	0	0	0	0	0		0
Waterline Replacement Ph. 2 0<		95,131	33,420	-		Ō				-	_	-		
WP#2 Partial Replat 0			0	0	0	0	0	0	0	0	_	-		
FM 1960 Utility Relocation 0 19,615 0 0 0 0 0 0 0 0 0 0 0 0 0 0 19,615 Smart Meters 134,929 182,317 0 0 0 0 0 0 0 0 0 0 0 0 0 0 0 0 317,246 Engineering on Major Repairs 85,905 85,302 0 0 0 0 0 0 0 0 0 0 0 0 0 0 0 0 0 172,206 132-151 Interconnects 0 0 0 0 0 0 0 0 0 0 0 0 0 0 0 0 0 0 0	Lift Station Nos. 2 & 3 Rehab	0	0			_				•	•	•		
Smart Meters 134,929 182,317 0 0 0 0 0 0 0 0 0 0 0 0 0 0 0 172,206 Engineering on Major Repairs 85,905 86,302 0 0 0 0 0 0 0 0 0 0 0 0 0 0 0 172,206 132-151 Interconnects 0 0 0 0 0 0 0 0 0 0 0 0 0 0 0 0 0 0 0		0	U	-	-	_	-		•	•	-		-	_
Engineering on Major Repairs 85,905 86,302 0 0 0 0 0 0 0 0 0 0 0 0 0 0 0 0 0 0		_					•	_	•	•	_	•		
132-151 Interconnects 0 0 0 0 0 0 0 0 0 0 0 0 0 0 0 0 0 0 0					-		-		-	-	-	Ū		
WP#2 West Discharge Line 0 0 0 0 0 0 0 0 0 0 0 0 0 0 0 0 0 0 0					-	_	-	_	_	-	-			
WP#2 HPT Addition 1,691 1,237 0 0 0 0 0 0 0 0 0 0 0 0 0 0 2,928 Waterline Replacement Ph. 1 11,379 6,165 0 0 0 0 0 0 0 0 0 0 0 0 0 0 0 17,543 Waterline Replacement Ph. 2 48,710 6,475 0 0 0 0 0 0 0 0 0 0 0 0 0 0 0 0 55,185 Lift Station Nos. 2 & 3 Rehab 0 6,720 0 0 0 0 0 0 0 0 0 0 0 0 0 0 0 0 0 56,720 WP#2 Partial Replat 1,966 1,037 0 0 0 0 0 0 0 0 0 0 0 0 0 0 0 0 0 3,002 FM 1960 Utility Relocation 4,020 22,809 0 0 0 0 0 0 0 0 0 0 0 0 0 0 0 0 0 0				-	_		_		_		-	_		
Waterline Replacement Ph. 1 11,379 6,165 0 0 0 0 0 0 0 0 0 0 0 0 0 17,543 Waterline Replacement Ph. 2 48,710 6,475 0 0 0 0 0 0 0 0 0 0 0 0 0 0 55,185 Lift Station Nos. 2 & 3 Rehab 0 6,720 0 0 0 0 0 0 0 0 0 0 0 0 0 0 0 0 0 0		v	Ū	_	-		_		-		_			
Waterline Replacement Ph. 1 48,710 6,475 0					•		-		-	-	-	_		
Lift Station Nos. 2 & 3 Rehab 0 6,720 0 0 0 0 0 0 0 0 0 0 0 0 6,720 WP#2 Partial Replat 1,966 1,037 0 0 0 0 0 0 0 0 0 0 0 0 0 0 3,002 FM 1960 Utility Relocation 4,020 22,809 0 0 0 0 0 0 0 0 0 0 0 0 0 0 0 0 26,829 Legal-FM 1960 Utility Reloc 18,140 41,860 0 0 0 0 0 0 0 0 0 0 0 0 0 0 0 0 0 0					-		-				•	_		
WP#2 Partial Replat 1,966 1,037 0 0 0 0 0 0 0 0 0 0 0 0 3,002 FM 1960 Utility Relocation 4,020 22,809 0 0 0 0 0 0 0 0 0 0 0 0 0 0 0 0 0 0		•		_	-		-		-	_	_			
FM 1960 Utility Relocation 4,020 22,809 0 0 0 0 0 0 0 0 0 0 0 0 0 26,829 Legal-FM 1960 Utility Reloc 18,140 41,860 0 0 0 0 0 0 0 0 0 0 0 0 0 59,999 0		_					_		-	•	-	Ō		
Legal-FM 1960 Utility Reloc 18,140 41,860 0 0 0 0 0 0 0 0 0 0 59,999 0					-		_				ō	0	0	
0				Õ	_				0	0	0	0	0	
TOTAL EXPENDITURES 587,411 572,703 0 0 0 0 0 0 0 0 0 0 0 0 1,160,114	· · · · · ·	•	•											
	TOTAL EXPENDITURES	587,411	572,703	0	0	0	0	0	0	0	0	0	0	1,160,114



Water District Bookkeeping

7/24/2020

Billing MAY 2020

HARRIS COUNTY MUNICIPAL UTILITY DISTRICT # 132

PRORATA SHARE OF COSTS FOR 8411 FM 1960 E LIFT STATION #1

Billing for invoices pa	aid through cash reports for;	HC #132	HC #151	HC #153	Total]
MAY 2020 End of Fiscal Year 5	v3 1/20	2,058 55.18%	380 10.18%	1,292 34.64%	3,729 100.00%	Connections
4/22-5/21/20	UTILITIES Hudson Energy @8411 FM1960E Cavallo Energy @8411 FM1960E 5216000551	1,562.12 0.00	288.19 0.00	980.64 0.00	2,830.96	
4/21-5/22/20	CenterPoint @8411 FM1960E 6989363-4	15.17	2.80	9.53	27.50	
5/1-5/31/20	OPERATIONS Repairs and Maintenance LS1/ST Mowing LS1 Stuckeys inv Mowing LS1 Stuckeys inv	3,181.62 0.00 0.00	586.97 0.00 0.00	1,997.31 0.00 0.00	5,765.90 0.00 0.00	
	CURRENT BALANCE DUE	4,758.92	877.96	2,987.48	8,624.36	-
	PRIOR BALANCE DUE	0.00	0.00	0.00		
	TOTAL BALANCE DUE	!	877.96	2,987.48		

Please make your check payable to: Harris County MUD #132 c/o Myrtle Cruz, Inc 3401 Louisiana Street Ste 400 Houston, TX 77002-9552

If you have any questions, please don't hesitate to call or email: Karrie Kay, bookkeeper for the district 713-759-1368 x125 karrie kay@mcruz.com

HC MUD 132 - City of Houston SPA Revenue

2013-2014	\$1,474,848.66
2014-2015	\$1,371,303.15
2015-2016	\$1,662,643.30
2016-2017	\$1,689,937.27

2017-2018				2019-2020			
Report date	Chck date	SPA date	<u>Amount</u>	Report date	Chck date	SPA date	<u>Amount</u>
7/20/2017	6/8/17	Mar 2017	152,294.51	7/18/2019	6/7/19	Mar 2019	152,017.84
8/17/2017	7/7/17	Apr 2017	123,242.98	8/15/2019	7/15/19	Apr 2019	139,490.52
9/21/2017	8/11/17	May 2017	132,056.36	9/19/2019	8/8/19	May 2019	138,741.56
10/19/2017	9/15/17	June 2017	156,096.53	10/17/2019	9/16/19	June 2019	161,104.01
11/16/2017	10/9/17	July 2017	116,929.97	11/21/2019	10/10/19	July 2019	136,418.68
12/20/2017	11/14/17	Aug 2017	119,006.13	12/19/2019	11/13/19	Aug 2019	133,792.89
1/18/2018	12/12/17	Sept 2017	189,003.42	1/16/2020	12/6/19	Sep 2019	155,461.86
2/15/2018	1/8/18	Oct 2017	148,148.07	2/20/2020	1/13/20	Oct 2019	137,557.60
3/15/2018	1/31/18	Nov 2017	164,394.60	3/19/2020	2/7/20	Nov 2019	149,539.09
4/19/2018	3/9/18	Dec 2017	227,333.88	4/16/2020	3/7/20	Dec 2019	205,115.59
5/17/2018	4/9/18	Jan 2018	131,206.03	5/21/2020	4/14/20	Jan 2020	125,736.55
6/14/2018	5/10/18	Feb 2018	129,615.83	6/18/2020	5/8/20	Feb 2020	113,811.76
	Total		\$1,789,328.31		Total		\$1,748,787.95

2018-2019				2020-2021			
Report date	Chck date	SPA date	<u>Amount</u>	Report date	Chck date	SPA date	<u>Amount</u>
7/19/2018	6/7/18	Mar 2018	177,157.32	7/16/2020	7/10/20	Mar 2020	147,691.11
8/16/2018	7/6/18	Apr 2018	132,507.43	8/20/2020	7/10/20	Apr 2020	122,005.57
9/20/2018	8/14/18	May 2018	144,374.99				
10/18/2018	9/7/18	Jun 2018	158,981.06				
11/15/2018	10/10/18	Jul 2018	132,991.92				
12/13/2018	11/9/18	Aug 2018	132,986.54				
1/17/2019	12/10/18	Sept 2018	147,739.96				
2/21/2019	1/9/19	Oct 2018	145,314.89				
3/21/2019	2/7/19	Nov 2018	129,390.52				
4/18/2019	3/7/19	Dec 2018	196,350.53				
5/16/2019	4/4/19	Jan 2019	113,547.83				
6/20/2019	5/10/19	Feb 2019	132,871.83				
	Total		\$1,744,214.82		Total		\$269,696.68

\$11,750,760.14

Total Collected

HC MUD 132 TexStar Logic Rate Sheet

\sim	\sim	IC.	$\overline{}$	~	$\overline{}$
[]	()	Ι.	()	н	(-

LOGIC.ORG						
Report date	<u>Rate</u>	Net.Asset.Value.	<u>Deposits</u>	<u>Withdrawals</u>	Account Balance	Market Balance
5/31/2016	0.5496	1.000086	\$0.00	\$0.00	\$0.00	\$0.00
6/30/2016	0.5640	1.000142	\$0.00	\$0.00	\$0.00	\$0.00
7/31/2016	0.5740	1.000380	\$2,150,000.00	\$0.00	\$2,150,000.00	\$2,150,817.00
8/31/2016	0.6218	1.000350	\$1,504.84	\$0.00	\$2,151,504.84	\$2,152,257.87
9/30/2016	0.7248	1.000310	\$1,281.69	\$0.00	\$2,152,786.53	\$2,153,453.89
10/31/2016	0.8112	1.000469	\$0.00	\$0.00	\$2,152,786.53	\$2,153,796.19
11/30/2016	0.8364	1.000251	\$1,483.21	-\$377,981.89	\$1,776,287.85	\$1,776,733.70
12/31/2016	0.8791	1.000251	\$2,757.88	\$0.00	\$1,779,045.73	\$1,779,492.27
1/31/2017	0.9642	1.000225	\$0.00	\$0.00	\$1,779,045.73	\$1,779,446.02
2/28/2017	0.9716	1.000157	\$401,456.79	\$0.00	\$2,180,502.52	\$2,180,844.86
3/31/2017	1.0089	1.000063	\$3,324.68	\$0.00	\$2,183,827.20	\$2,183,964.78
4/30/2017	1.0739	1.000059	\$0.00	\$0.00	\$2,183,827.20	\$2,183,956.05
5/31/2017	1.0761	1.000019	\$3,925.22	\$0.00	\$2,187,752.42	\$2,187,793.99
	1.1333	1.000019	\$2,037.89	\$0.00	\$2,189,790.31	\$2,189,790.31
6/30/2017			\$0.00	\$0.00	\$2,189,790.31	\$2,189,790.31
7/31/2017	1.2408	1.000000		\$0.00	\$2,592,097.85	\$2,594,301.13
8/31/2017	1.2660	1.000850	\$402,307.54	\$0.00	\$2,594,593.54	\$2,594,671.38
9/30/2017	1.2827	1.000030	\$2,495.69			
10/31/2017	1.2845	1.000011	\$722,735.38	\$0.00	\$3,317,328.92	\$3,317,365.41
11/30/2017	1.2913	1.069500	\$5,873.02	\$0.00	\$3,323,201.94	\$3,554,164.47
12/31/2017	1.3784	1.176200	\$0.00	\$0.00	\$3,323,201.94	\$3,908,750.12
1/31/2018	1.5224	1.177000	\$1,203,890.35	\$0.00	\$4,527,092.29	\$5,328,387.63
2/28/2018	1.5898	1.170000	\$4,963.47	\$0.00	\$4,532,055.76	\$5,302,505.24
3/31/2018	1.7228	1.290000	\$5,527.08	\$0.00	\$4,537,582.84	\$5,853,481.86
4/30/2018	1.9293	1.280000	\$6,639.38	\$0.00	\$4,544,222.22	\$5,816,604.44
5/31/2018	2.0273	1.290000	\$7,205.52	\$0.00	\$4,551,427.74	\$5,871,341.78
6/30/2018	2.1078	1.300000	\$15,735.01	\$0.00	\$4,567,162.75	\$5,937,311.58
7/31/2018	2.1750	1.300000	\$1,000,000.00	\$0.00	\$5,567,162.75	\$7,237,311.58
8/31/2018	2.1843	1.300000	\$16,925.13	\$0.00	\$5,584,087.88	\$7,259,314.24
9/30/2018	2.2112	1.300000	\$8,517.48	\$0.00	\$5,592,605.36	\$7,270,386.97
10/31/2018	2.3320	1.300000	\$11,076.96	\$0.00	\$5,603,682.32	\$7,284,787.02
11/30/2018	2.4072	1.300000	\$0.00	\$0.00	\$5,603,682.32	\$7,284,787.02
12/31/2018	2.4805	1.300000	\$22,914.14	\$0.00	\$5,626,596.46	\$7,314,575.40
1/31/2019	2.5949	1.300000	\$12,399.38	\$0.00	\$5,638,995.84	\$7,330,694.59
2/28/2019	2.6090	1.300000	\$11,285.84	\$1,300,000.00	\$6,950,281.68	\$9,035,366.18
3/31/2019	ଉ.6015	1.300000	\$13,621.30	\$246,381.64	\$7,210,284.62	\$9,373,370.01
4/30/2019	2.5838	1.300000	\$0.00	\$0.00	\$7,210,284.62	\$9,373,370.01
5/31/2019	2.5410	1.300000	\$30,905.73	\$0.00	\$7,241,190.35	\$9,413,547.46
6/30/2019	2.4927	1.300000	\$14,833.27	\$0.00	\$7,256,023.62	\$9,432,830.71
7/31/2019	2.4550	1.300000	\$15,129.11	\$0.00	\$7,271,152.73	\$9,452,498.55
8/31/2019	2.2952	1.300000	\$263,331.27	\$0.00	\$7,534,484.00	\$9,794,829,20
9/30/2019	2,1733	1.300000	\$13,907.47	\$0.00	\$7,548,391.47	\$9,812,908.91
10/31/2019	2.0578	1.300000	\$13,192.73	\$0.00	\$7,561,584.20	\$9,830,059.46
11/30/2019	1.8429	1.300000	\$498,433.72	\$0.00	\$8,060,017.92	\$10,478,023.30
12/31/2019	1.8173	1.300000	\$262,647.24	\$0.00	\$8,322,665.16	\$10,819,464.71
	1.7978	1.300000	\$25,247.89	-\$380,000.00	\$7,967,913.05	\$10,358,286.97
1/31/2020		1.300000	\$11,519.77	\$0.00	\$7,979,432.82	\$10,373,262.67
2/29/2020	1.7619			-\$500,000.00	\$7,489,096.73	\$9,735,825.75
3/31/2020	1.4261	1.300000	\$9,663.91 \$252.785.07		\$7,469,096.73	\$9,733,623.73
4/30/2020	1.0562	1.300000	\$252,785.07	-\$365,000.00		\$9,080,322.33
5/31/2020	0.8116	1.300000	\$257,981.53	-\$650,000.00	\$6,984,863.33 \$6,733,655,74	
6/30/2020	0.6260	1.300000	\$3,792.41	-\$265,000.00	\$6,723,655.74	\$8,740,752.46
7/31/2020	0.4203	1.300000	\$2,450.14	-\$230,000.00	\$6,496,105.88	\$8,444,937.64

INVESTMENT REPORT, AUTHORIZATION AND REVIEW

Report for

Harris County MUD #132

Prepared for the reporting period ("Period") from

7/1/2020

to

7,470,557.11

7/31/2020

wam:

Investment Pools	Rate	Beginning Value for Period			Gain (Loss) to	Deposits or	Ending Value for Period		eriod
fund		Book	N.A.V.	Market	Market Value	(Withdrawals)	Book	N.A.V.	Market
OP Logic (TexStar)	0.4203%	6,723,655.74	1.30000	8,740,752.46	0.00	(227,549.86)	6,496,105.88	1.30000	8,444,937.64
	0.4203%	6,723,655.74		8,740,752.46	0.00	(227,549.86)	6,496,105.88	•	8,444,937.64

Certificates of Deposits		Purchase	Term in	Begin Value	Interest accrued	Deposits or	Ending Value	Date of	Date of
fund		Value	Days	for Period	this period	(Withdrawals)	for Period	Purchase	Maturity
OA Spirit of Texas	1.80%	240,000.00	366	241,562.30	366.90	0.00	241,929.21	2/20/2020	2/20/2021
OA Veritex Bank	1.80%	240,000.00	366	241,562.30	366.90	0.00	241,929.21	2/20/2020	2/20/2021
OA Texas Exchange Bank	2.26%	240,000.00	182	241,902.12	460.67	0.00	242,362.78	2/24/2020	8/24/2020
OA Wallis State Bank	1.10%	240,000.00	365	240,831.78	224.22	0.00	241,056.00	3/8/2020	3/8/2021
OA Central Bank	2.10%	240,000.00	366	244,156.27	428.05	0.00	244,584.33	9/4/2019	9/4/2020
OA Austin Capital was Libertab	2.05%	240,000.00		243,989.92	417.86	0.00	244,407.78	9/9/2019	9/9/2020
OA Texan Bank	0.65%	240,000.00		0.00	105.16	240,000.00	240,105.16	7/8/2020	7/8/2021
OA Allegiance Bank	0.50%	240,000.00		0.00	72.33	245,281.64	245,353.97	7/10/2020	1/8/2021
3	1.5992%	960,000.00	366	488,146.19	1,023.40	485,281.64	974,451.23		305
		•		·					

Compliance Statement.

total investments

The investments (reported on above) for the Period are in compliance with the investment strategy expressed

in the District's Investment Policy and the Public Funds Investment Act.

366

Review.

This report and the District's Investment Policy are submitted to the Board for its review and to make any changes

9,228,898.65

thereto as determined by the Board to be necessary and prudent for the management of District funds.

Signatures.

Myrtle Cruz, Inc. \invest.xls version 2.4

Investment Officer

0.6271%

(please sign & date)

Mary Jarmon - Recent PFIA Training Date: 10/2019

7,683,655.74

Bookkeeper (Myrtle Cruz, Inc.)

257,731.78

Karrie Kay

1,023.40

-12-

RESOLUTION REVIEWING INVESTMENT POLICY AND MAKING ANY DESIRABLE CHANGES THERETO

WHEREAS, the Board of Directors of HARRIS COUNTY MUNICIPAL UTILITY DISTRICT NO. 132 (the "Government Entity") has adopted an investment policy, as amended; and

WHEREAS, the Board of Directors (the "Board") now wishes to review its Amended and Restated Investment Policy, as adopted by the Board on August 15, 2019, and make any desirable changes thereto; and

WHEREAS, the Board has previously designated its Bookkeeper to be the District's investment officer and to exercise responsibility for the investment of District Funds;

NOW, THEREFORE, BE IT RESOLVED by the Board that:

The Board has reviewed its investment policy and investment strategies.

The Board adopts the following changes to its investment policy and investment strategies:

None.

The Board has reviewed its methods of purchasing investments and hereby adopts the brokers listed on *Exhibit A* attached hereto as those brokers that are authorized to engage in investment transactions with the Government Entity.

DATED THIS 20th day of August, 2020.

	HARRIS COUNTY MUNICIPAL UTILIT DISTRICT NO. 132	Ϋ́
	By: Name: Title:	
ATTEST:		
By: Name:		
Title:		

EXHIBIT A

INVESTMENT POLICY

SECTION 1. *Purpose*. The purpose of this Investment Policy is to adopt rules and regulations which clearly set forth the District's investment strategy for each of the accounts under its control, emphasize safety of principal and liquidity, address investment diversification, investment limitations, and the quality and capability of investment management, to specify the scope of authority of those officers or employees of the District designated to invest District Funds (defined herein as those funds in the custody of the District that the District has the legal authority to invest), to designate one or more officers or employees of the District to be responsible for the investment of such District Funds, and to provide for periodic review of the investment of District Funds.

SECTION 2. *Investment Rules*. The Board of Directors of the District adopts the rules attached to this Policy as Exhibits 1 through 6 to govern the investment of District Funds and to specify the scope of authority of those officers and employees of the District designated to invest District Funds, which rules shall supersede any investment rules previously adopted by the District. The Board of Directors directs that its Investment Officer, the Bookkeeper for the District, and the Tax Assessor/Collector for the District maintain the investments of the District in a manner consistent with those rules and regulations, and with the Public Funds Investment Act, Chapter 2256, Government Code.

SECTION 3. Review of District Investments. The Bookkeeper for the District will report to the Board of Directors of the District at each of their regular meetings concerning the status of District investments.

SECTION 4. Review of Policy. The Board shall review this Investment Policy and its investment strategies at least on an annual basis. In conjunction with its annual financial audit, the Board shall cause to be performed a compliance audit of management controls on investments and adherence to the District's established investment policies.

EXHIBIT 1

General

The following rules shall apply to those funds in the custody of the District that the District has the legal authority to invest ("District Funds").

A. General Principles.

The investment policy of the District is to invest District Funds only in instruments which maintain the principal and liquidity of District Funds, to the extent necessary for District activities. Yield earned on District Funds is a secondary consideration compared to safety of principal and liquidity; however, if safety of principal and liquidity needs are met, the District will invest in instruments which give it the highest yield.

B. Diversification.

The District will continuously attempt to diversify its portfolio to reduce risk. The portion of its investment portfolio invested in direct obligations of the U.S. Government or certificates of deposit insured by the Federal Deposit Insurance Corporation will be diversified in terms of maturity. If the portion of the District's portfolio invested in obligations of federal agencies and instrumentalities exceeds \$500,000, the District will attempt to invest in instruments issued by more than one agency or instrumentality and in instruments of various maturities. The District will not invest more than \$500,000 in a certificate of deposit or deposits issued by the same financial institution. The District recognizes that by investing District Funds in investment pools, it can diversify its portfolio because each participant in the pool has a pro rata share of a number of instruments, such as repurchase agreements with various providers.

C. Maturity.

The District will not invest in an obligation which matures more than two years from the date of purchase.

D. Yield Differential.

The bookkeeper shall deposit funds into a governmental investment pool which invests in commercial paper rather than FDIC-insured certificates of deposit only if the difference in interest rate is 0.30% or more.

E. Quality and Capability of Investment Management.

The District will employ a Bookkeeper who is experienced in investing public funds and will consult with the Bookkeeper on investment opportunities. The District will consult with its financial adviser before investing in any investments which are new to it. The Board also recognizes that it may take advantage of professional investment advice by investing in investment pools.

F. <u>Depositories</u>.

All uninvested District Funds shall be deposited in the District's depository bank or banks unless otherwise required by orders or resolutions authorizing the issuance of the District's bonds. To the extent such District Funds in the depository bank or banks are not insured by the Federal Deposit Insurance Corporation, they shall be secured in the manner provided by law for the security of District funds and each depository shall report the market value of such collateral on its reports to the District. The District shall enter into a depository pledge agreement meeting the standards of the Financial Institutions Reform and Recovery Act with each of its depositories in which it invests more than the Federal Deposit Insurance Corporation insured amount.

G. Disbursements.

Any transfer of District Funds for the benefit of a third person shall, after approval by the Board, be made by a draft executed by at least three directors or by wire transfer pursuant to the District's Wire Transfer Agreement with its depository bank.

H. Amendment.

In the event State law changes and the District cannot invest in the investments described in this policy, this policy shall automatically be conformed to existing law.

EXHIBIT 2

Authorized Investments.

District Funds may be invested in any category of investments authorized under the Public Funds Investment Act, which has been approved by the Board. The following categories are approved:

- 1. Obligations, including letters of credit, of the United States or its agencies and instrumentalities, including the Federal Home Loan Banks;
- 2. Other obligations, the principal and interest of which are unconditionally guaranteed or insured by, or backed by the full faith and credit of, this state or the United States or their respective agencies and instrumentalities, including obligations that are fully guaranteed or insured by the Federal Deposit Insurance Corporation or by the explicit full faith and credit of the United States;
- 3. Certificates of deposit issued by a depository institution that has its main office or a branch office in this state which are (1) guaranteed or insured by the Federal Deposit Insurance Corporation or its successor or the National Credit Union Share Insurance Fund or its successor, or (2) secured by (a) obligations described in sub caption 1 or 2 above, or (b) obligations of states, agencies, counties, cities, and other political subdivisions of any state rated as to investment quality by a nationally recognized investment rating firm not less than A or its equivalent, or (c) secured in accordance with the Public Funds Collateral Act or any other manner and amount provided by law for deposits of the District; provided such obligations are marked to market at least monthly, have a market value at least equal to the deposit and are pledged to the District only and held by a third-party custodian;
- 4. An investment pool that meets the requirements of the Public Funds Investment Act, including the maintenance of an AAA, AAA-m or an equivalent rating by at least one nationally recognized rating service;
- 5. Other investments authorized by law and approved by the Board by resolution or minute entry.
- 6. Interest-bearing banking deposits that are guaranteed or insured by (1) the Federal Deposit Insurance Corporation or its successor; or (2) the National Credit Union Share Insurance Fund or its successors; and
- 7. Interest-bearing banking deposits other than those described by sub caption 6 above if:
- a. the funds invested in the banking deposits are invested through: (a) a broker with a main office or branch office in this state that the Board selects from the list required by the Public Funds Investment Act; or (b) a depository institution with a main office or branch office in this state that the Board selects;
 - b. the broker or depository institution selected as described above arranges

for the deposit of the funds in the banking deposits in one or more federally insured depository institutions, regardless of where located, for the District's account;

- c. the full amount of the principal and accrued interest of the banking deposits is insured by the United States or an instrumentality of the United States; and
- d. the Board appoints as the District's custodian of the banking deposits issued for the District's account: (a) the depository institution selected as described in sub caption a above; (b) an entity qualified to serve as a custodian under the Public Funds Collateral Act; or (c) a clearing broker dealer registered with the Securities and Exchange Commission and operating under SEC Rule 15c3-3 (the Customer Protection Rule).

All transactions, except investments in investment pools and mutual funds (to the extent authorized), shall be settled on a delivery versus payment basis.

EXHIBIT 3

Investment Strategies.

The District's investment strategy for each of its accounts follows:

- 1. Operating Account. The Operating Account is used for all operations and maintenance needs of the District. The highest priority for this account is safety of principal and liquidity; when these are met, yield is considered. An amount equal to two months of normal operational costs must be kept extremely liquid for normal uses; the amount in excess of two months of normal operational costs should be kept in investments that may be liquidated easily if the need arises. The District's general guidelines for diversification and maturity apply to this account.
- 2. <u>Debt Service Account.</u> The Debt Service Account is used to pay the District's debt service. The highest priority for this account is safety of principal. Since the District knows the amount of its debt service and when it becomes due, investments for this account should be structured so that they match debt service needs. When safety of principal and liquidity to match debt service are assured, yield is considered. Since District Funds in this account may not be needed for a year or more, longer term instruments should be considered, within the general guideline for maturity set forth in this investment policy, to increase yield. Since the amount of District Funds in this account will probably be quite large, diversification of investments may be necessary and the District's general policy on diversification should be used.
- 3. <u>Capital Projects Account.</u> The Capital Projects Account is used to pay for capital projects of the District. The highest priority for this account is safety of principal. The District believes that it will know ahead of time when disbursements need to be made from this account. Therefore, investments in this account should be structured so they mature or can be liquidated on the dates disbursements must be made. When safety of principal and liquidity to match disbursement dates are assured, yield is considered. Since District Funds in this account may not be needed for a year or more, longer term instruments should be considered, within the general guideline for maturity set forth in the investment policy, to increase yield. Alternatively, bond proceeds which will reimburse the developer may only be in the account for a day or two; in this case, an investment pool should be utilized. Investment diversification for the large amount of District Funds that may be deposited to this account for a day or two can be achieved through use of an investment pool. In cases where the District has a large amount of District Funds in this account for longer periods, the District's general policy on diversification should be used.

EXHIBIT 4

Authority and Duties of Officers and Employees.

The following rules shall apply to the officers and employees of the District designated to invest District Funds.

- 1. No person may deposit, withdraw, invest, transfer, or otherwise manage District Funds without express written authority of the Board of Directors of the District (the "Board").
- 2. The bookkeeper for the District, under the supervision of the Board, shall invest and reinvest District Funds only in those investments authorized under this investment policy or by the Board.
- 3. The bookkeeper for the District, under the supervision of the Board, shall prepare a written report concerning the District's investment transactions for each quarter which describes in detail the investment position of the District as of the date of the report. The report shall contain a summary statement, of each fund that states the beginning market value for the reporting period, ending market value for the period, and fully accrued interest for the reporting period. The report shall also state (a) the book value and market value of each separately invested asset at the end of the reporting period by the type of asset and fund type invested, (b) the maturity date of each separately invested asset that has a maturity date, (c) the account for which each individual investment was acquired, and (d) whether the investment portfolio complies with the investment strategy expressed in these investment policies and the Public Funds Investment Act. The report shall be presented to the Board at least quarterly within a reasonable time after the end of the period.
- 4. In the event District Funds are invested in certificates of deposit, the bookkeeper shall solicit bids from at least two bidders. Bids may be obtained orally, in writing, electronically, or in any combination of those methods.
- 5. The bookkeeper for the District shall secure an executed copy of the form attached as Exhibit 5 from any business organization offering to engage in an investment transaction with the District. For purposes of this paragraph, a business organization is defined as an investment pool or investment management firm under contract with the District to invest or manage the District's investment portfolio that has accepted authority granted by the Board under the contract to exercise investment discretion in regard to the District's funds.

51159500.1 - 8 -

EXHIBIT 5

ACKNOWLEDGEMENT OF RECEIPT OF INVESTMENT POLICY

(the "Pool").	I am a qualified representative of	<u> </u>	
2.	I am a qualified representative of	f	
(the "Advisor	r'').		
3. investment po	_	visor has received and reviewed the Go	vernment's
controls in a transactions of the Governm an analysis of subjective in- not made the	an effort to preclude imprudent conducted between the Government ent's investment policy, except to of the makeup of the Government exestment standards, or relates to in	visor has implemented reasonable prodinvestment activities arising out of and the Pool/Advisor that are not authe extent that this authorization is det's entire portfolio, requires an interpresent transactions of the Government actual arrangements over which the nent authority.	investment thorized by ependent on pretation of tent that are
Da	ted this day of	, 20	
Tit	:le:		
Bu	siness:		

51159500.1 - 9 -

EXHIBIT 6

Monitoring Market Price and Ratings of Investments

The bookkeeper will monitor the market price of the District's investments at least quarterly and such information shall be included on each investment report. The following methods of monitoring investments shall be utilized:

- 1. Certificates of deposit may be valued at their face value plus any accrued but unpaid interest.
- 2. Shares in money market funds and investment pools may be valued at the current share price.
- 3. Other investment securities may be valued in any of the following ways, at the discretion of the bookkeeper:
 - a. the lower of two bids for such investment securities from securities dealers;
 - b. the average of the bid and asked prices for such investment securities as published in The Wall Street Journal or The New York Times;
 - c. the bid price published by a nationally recognized pricing service; or
 - d. such other method as may be approved by the Board.

The bookkeeper shall monitor credit ratings of the District's investments and will take all prudent measures consistent with this Investment Policy to liquidate any of the District's investments that fail to meet the minimum required rating for such investment as set forth in the Public Funds Investment Act or Exhibit 2 hereof.

51159500.1 - 10 -

EXHIBIT A LIST OF AUTHORIZED BROKERS MYRTLE CRUZ,INC. REVISED 3/31/2020

AMEGY BANK
ALLEGIANCE BANK
AMERICAN BANK OF COMMERCE (ABC BANK)
AMERICAN NATIONAL BANK OF TEXAS

AMERANT BANK
AUSTIN CAPITAL BANK
BANCORPSOUTH BANK
BANK OF AMERICA

BANK OF AMERICA / MERRILL LYNCH BANK OF NEW YORK MELLON

BANK OF TEXAS
BANK OF OZARKS
BANK OF THE WEST
BLACKROCK INVESTMENTS

BB&T BBVA

BUSINESS BANK OF TEXAS

BEAL BANK
CADENCE BANK
CAPITAL ONE
CAPITAL BANK
CENTRAL BANK

CHASEWOOD BANK CITIBANK N.A. COMERICA BANK

COMMERCIAL STATE BANK COMMUNITY BANK OF TEXAS COMMUNITY STATE BANK

EDWARD JONES
EAST WEST BANK
FEDERATED INVESTORS,INC.
FIDELITY INVESTMENTS
FIRST FINANCIAL BANK
FIRST BANK OF TEXAS

FIRST CITIZENS BANK AND TRUST

FIRST NAT'L. BANK TEXAS / FIRST CONVENIENCE BANK

THE FIRST NATIONAL BANK BASTROP
THE FIRST NATIONAL BANK EDINBURG
THE FIRST STATE BANK - ANGLETON
FIRST TEXAS BANK
FROST BANK

GUARANTY BANK & TRUST N.A.
HERITAGE BANK (now **Third Coast Bank**)

HERRING BANK
HILLTOP SECURITIES
HOMETOWN BANK N.A.
IBERIA BANK
INDEPENDENT BANK

INTERNATIONAL BANK OF COMMERCE
JP MORGAN CHASE
LEGACY TEXAS BANK
LEGG MASON INC.

LOGIC
LONE STAR BANK
LONE STAR INVESTMENT POOL
LOWERY BANK
MIDSOUTH BANK N.A.
MOODY NATIONAL BANK
MORGAN STANLEY

NEW FIRST NATIONAL BANK OF ROSENBERG

ORIGIN BANK
PIONEER BANK
PLAINS CAPITAL BANK
PLAINS STATE BANK
PREFERRED BANK
PROSPERITY BANK
PFM ASSET MANAGEMENT LLC

R BANK

RAYMOND JAMES FINANCIAL, INC. RBC CAPITAL MARKETS REGIONS BANK ROBERT BAIRD

SANTANDER BANK N.A.
SIMMONS BANK
SPIRIT OF TEXAS BANK
SOUTHSIDE BANK

STATE STREET BANK AND TRUST

TEXAS CLASS TEXPOOL

TEXSTAR INVESTMENT POOL TEXAN BANK (formerly Bank of Fort Bend)

TEXAS CAPITAL BANK
TEXAS FIRST BANK
TEXAS EXCHANGE BANK
TEXAS GULF BANK

TIB - THE INDEPENDENT BANKERS BANK

TEXAS CITIZENS BANK
THE FIRST STATE BANK
STATE BANK OF TEXAS
THIRD COAST BANK
TRUSTMARK NATIONAL BANK
UBS FINANCIAL SERVICES
UNITED BANK OF EL PASO DEL NORTE

UNITED TEXAS BANK
UNITY NATIONAL BANK
US BANK
VERITEX COMMUNITY BANK

WALLIS BANK
WELLS FARGO BANK
WELLS FARGO INVESTMENTS
WELLS FARGO SECURITIES
WEST STAR BANK

WOODFOREST NATIONAL BANK





Harris County MUD 132
Operations Report for the month of
July 2020
8/20/2020

Allen Jenkins Senior Account Manager

Executive Summary

Previous Meeting Action Item Status

Item	Location	Description	Status
AMR meter change out		256 5/8 shipped on 7/24 24 left in stock. 1621 changed as of 8/12	

Current Items Requiring Board Approval

Request	Location	Description	Est. Cost

Compliance Summary

- Water Distribution -- Monthly Bacteriological Samples were taken throughout the district. All came back compliant (no coliform found; no E. coli found).
- Current Annual Avg. CL2 Res. 1.97 Mg/l
- Wastewater Collection All Compliant

Operations Summary:

- Potable Water Production
- Total water Billed for the month 32,659,000
- Total water Pumped for the month 37,312,000
- Accountability 90.9%
- Potable Water Distribution
- Repaired 3 water line leaks

Performed 1 Level and sod

- Sanitary Sewer Collection
- Purchased and Applied degreaser for the sewer lines
- Builder Services / Inspection
- Customer Care
- Delinquent letters mailed 105
- Delinquent Tags Hung 39
- Disconnects for non-Payment 0
- There are 2 Accounts for Consideration to write offs this month totaling \$4.80
- There is 1 account for Consideration to send to Collections totaling \$35.80



OPERATIONS EXPENSES:			July 2020	2 MONTHS YTD
BASIC OPERATIONS			\$11,177.50	\$22,315.00
POSTAGE, MAILING, COPIES, ETC.			4,033.80	7,638.80
WATER TAPS NO.	0 RESIDENTIAL, 0	COMMERCIAL	0.00	0.00
SEWER TAPS NO.	0 RESIDENTIAL, 0		0.00	50.00
WATER PLANT MAINTENANCE	, -		9,865.88	15,829.36
WATER LINE MAINTENANCE			68,582.88	126,083.04
SEWER LINE MAINTENANCE/DRAIL	NAGE DITCH		1,851.84	7,962.77
TEMPORARY METER			0.00	0.00
BUILDER LOT INSPECTION			0.00	0.00
LIFT STATION MAINTENANCE			3,337.82	37,935.79
ADMINISTRATIVE			24.47	546.32
CREDIT MEMO			0.00	188.09
TOTAL AMOUNT INVOICED			\$98,874.19	\$218,172.99
MAINTENANCE COSTS FOR LIFT S	TATION NUMBER	1	\$1,544.60	\$32,851.30
BUILDER DAMAGES	CURRENT	30-60 DAYS	60-90 DAYS	OVER 90 DY
CITY OF HOUSTON	\$0.00	\$0.00	\$0.00	\$16,369.06
SHAW DRILLING	\$0.00	\$0.00	\$0.00	\$6,518.49
	\$0.00	\$0.00	\$0.00	\$0.00
	\$0.00	\$0.00	\$0.00	\$0.00
	\$0.00	\$0.00	\$0.00	\$0.00
TAP ACTIVITES				
WATER TAP FEES	1 RESIDENTIAL,	0 COMMERC	\$1,050.00	\$1,050.00
SEWER TAP FEES	1 RESIDENTIAL,		400.00	\$400.00
OTHER FEES/TEMP MTR	1 RESIDENTIAL,		5,669.00	\$5,669.00
ASSESSMENT FEES/BUILDER DEP	•		1,000.00	\$1,000.00
ENDING NUMBER OF WATER CON		ENTIAL	.,000.00	1745
ENDING NUMBER OF WATER CON				199
ENDING NUMBER OF SEWER CON				1822
WATER BILL RECEIVABLES				
30 DAY				\$11,241.04
60 DAY				3,409.20
90 DAY				2,165.18
				=,:55:10

WATER PLANT OPERATIONS:

	BEGINNING	ENDING	GALLONS	GALLONS
TOTAL WATER PUMPED	6/26/2020	6/25/2020	37,312,000	70,266,000
AMOUNT FLUSHED & WATER BRE	EAKS & 151 Intercon	nect	1,258,500	2,600,500
AMOUNT BILLED			32,659,000	60,873,000
ESTIMATED INTERCONNECTION	JSAGE THIS PERIC	D FROM 152	0	0
PERCENT BILLED VS. PUMPED (II	NCLUDES INTERCO	NN)	90.90%	90.33%
GALLONS COMMERCIAL, APARTM	MENTS, IRRIGATION	1	9,636,000	19,093,000
GALLONS RESIDENTAIL			23,023,000	41,780,000

HARRIS COUNTY MUNICIPAL UTILITY DISTRICT NO. 132 MAJOR MAINTENANCE SUMMARY July 2020



LIFT STATION MAINTENANCE

1. There are no major maintenance items to report this month.



SEWER LINE MAINTENANCE

1. There are no major maintenance items to report this month.



WATER LINE MAINTENANCE

1. Replaced the leaking seat assembly on the fire hydrant at 7821 FM 1960 East on June 19, 2020 and placed back in service.

Cost: \$1,207.69

2. Removed and replaced the main line valve stack at 20246 Atascocita Lake Drive, exercised the valve, backfilled and cleaned the area on July 14, 2020. Leveled the area and replaced the sod on July 21, 2020.

Cost: \$3,052.98

3. Exposed, removed and replaced the leaking service line at 19710 Sweet Forest on August 3, 2020. Backfilled and cleaned the area.

Cost: \$3,219.16

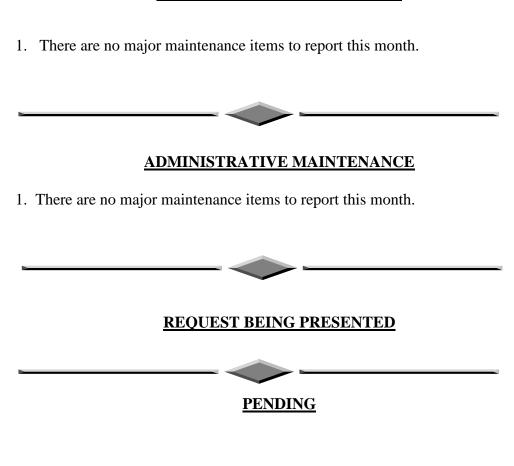
4. Exposed, removed and replaced the leaking service line at 20406 Dawnmist Court on July 20, 2020, backfilled and cleaned the area.

Cost: \$1,600.83

5. Exposed and located the main line valve at FM 1960 at Pine Echo on July 27, 2020.

Cost: \$1,747.29

WATER PLANT MAINTENANCE



HARRIS COUNTY MUNICIPAL UTILITY DISTRICT NO. 132 HISTORICAL MAJOR MAINTENANCE SUMMARY Jui-20

	WATER PLANT #1	
REPAIR DATE	DESCRIPTION	COST
Jan-15	INSTALLED SECURITY SYSTEM	\$1,680.12
	REPAIR LEAK ON PO4 PUMP	\$685.36
	REPLACED BP3 OVERLOAD RELAY	\$740.74
	REPLACED MERCOID SWITCH	\$975.87
	REPLACED AIR LINE	\$600.49
	INSTALLED WELL LOANER MOTOR REPAIRED WELL 1	\$1,320.23 \$53,468.64
	WASHED AND CLEANED HPT	\$1,007.26
	INSTALLED WIRELESS PHONE SERVICE	\$741.03
Feb-16	WIRED IN BOOSTER PUMP 1	\$549.83
	INSTALLED ALTITUDE GAUGE	\$591.72
	REPLACED 12" CHECK VALVE	\$3,424.14
	INSTALL AUTO DIALER LOANER	\$942.36
	CLEAN GST 1 REPAIRED ATS	\$15,892.56 \$4,949.32
	ANNUAL WELL TEST	\$550.00
	REPAIRED AUTO DIALER	\$1,615.31
	REPLACED SOIL AND SEED	\$1,354.62
Feb-17	REMOVED MANWAY	\$546.88
	CLEANED THE GST AND HPT	\$2,254.55
	REPAIRED BLEACH TANK DISPLAY	\$727.59
	CONNECTED AIR COMPRESSOR TO HPT	\$1,504.71
	REMOVED MANWAY REPAIRED BLEACH LINE	\$559.50 \$667.10
	CLEANED THE GST	\$4,770,49
	REINSTALLED MANWAY	\$769.91
	CLEANED GST AND HPT	\$6,234,49
	REPLACED BP CONTACTS & WP2	\$6,923.54
	REMOVED MANWAY	\$671.69
	CLEANED THE GST	\$1,782.73
	REPLACED WELL MOTOR	\$42,445.70
	REMOVED MANWAY	\$559.82
	CLEANED GST 1, HPT 1 AND 3	\$3,054.39
	CLEANED WELL CONTACT REPAIRED HOA BP3	\$908.26
	REINSTALLED MANWAY	\$624.88 \$873.74
	REPLACED GASKET, REINSTALLED MANW	
	REPLACED BATTERIES	\$585.43
	REINSTALLED MANWAY	\$891.83
May-18	REPLACED MANWAY GASKET	\$858.36
	REMOVED MANWAY GST 2	\$836.65
	CLEANED GST 2	\$5,101.70
	REINSTALLED MANWAY	\$582.67
	REPLACED AIR CONDITIONER REPLACED AIR COMPRESSOR BELT	\$1,117.29 \$2.257.20
	REPLACED BP2 PACKING	\$647.68
	REPAIRED LEAKING AIR RELEASE VALVE	\$613.61
	REPLACED SOFT START	\$10.621.02
Jan-19	REPLACED AIR RELEASE VALVE	\$579.31
Jan-19	REPAIRED WELL MOTOR	\$29,801.20
	REPLACED HOA SWITCH	\$877.35
	REPLACED BLEACH PUMP	\$2,400.00
	REPLACED AC PRESSURE SWITCH	\$1,031.91
	INSTALLED BACKUP BLEACH PUMP REPLACED SOIL FROM BLEACH LEAK	\$2,400.00
	ADJUST A/C BELT	\$2,453.95 \$732.37
	CALIBRATE PLC	\$2,878.74
	REPLACE A/C BELT	\$1,274.35
	WELL TESTING	\$1,210.00
Mar-20	REPLACED GENERATOR BATTERIES	\$1,147.01
	REPLACED BP4MOTOR	\$17,385.50
	REPAIRED GENERATOR EXHAUST	\$3,755.30
	PURCHASED BLEACH PUMP ROLLER	\$1,949.24
	SEALED WELL BASE	\$617.11
Jun-20	REPAIRED BULK HEAD	\$508.83
	TOTAL	\$263,443.12

REPAIR DATE DATE DESCRIPTION Jan-15, INSTALLED SECURITY SY, Jan-15, REPLACED HET PRESSUR Jan-15, REPLACED HET PRESSUR Jan-15, REPLACE VENT SCREEN, Apri-15 TICHTHENED WELL PHASE Jun-15, REPLACED WOSTER PUM Aug-15 REPLACED WELL MOTOR Sep-15, REMOVED MANNAY Oct-15, REPLACED WELL MOTOR Sep-15, REMOVED HANNAY Oct-16, REPLACED WELL METOR Apri-16, REPLACED WELL METOR Apri-16, REPLACED OVERLAGED NOV-16, ANNUAL WELL TEST NOV-16, PULLED BOOSTER PUMP I Dac-16, DEWINED AND WINED BP Dac-16, DEWINED AND WINED AP Dac-16, DEWINED AND WINED Dac-16, DEWINED AND WINED Dac-16, DEWINED Dac-17, INVESTIGATED BY MOTOR 3, Dac-17, INVESTIGATED GENERAT NOV-17, OLDANDA AND CLEANED EAST-17, VACTORED AND CLEANED EAST-18, INSTALLED BY MATOR Sep-17, VACTORED AND CLEANED EAST-18, INSTALLED BY MATOR MS-17, VACTORED AND CLEANED EAST-18, INSTALLED BY MATOR MS-18, REPLACE CHEMICAL ROOM MS-18, REPLACE CHEMICAL ROOM MS-18, REPLACED DONTROL TEMP MS-18, REPLACED DONTR		
Jan-15 REPLACED HPT PRESSUR F6H-15 REPLACE VENT SCREEN (Apri-15 TIGHTENED WELL PHASE Jan-15 RESET SOFT START J Jan-16 REPLACED BOOSTER PLA Jan-16 REPLACED BOOSTER PLA Jan-16 REPLACED BOOSTER PLA JAN-16 REPLACED BOOSTER PLA OCH-15 CLEANED HPT F6H-16 REPAIRED WELL METER OCH-15 CLEANED HPT F6H-16 REPAIRED BOOSTER PLA JAN-16 REPLACED OVERLOAD BL NOW-16 ANNIAL WELL TEST NOW-16 REPLACED OVERLOAD BL DOCH-16 REPLACED OVERLOAD BL DOCH-16 REPLACED HPT PROBES JAN-17 PLAIED BP MOTOR F6H-17 REINSTALLED BP MOTOR F6H-17 REINSTALLED BP MOTOR SH-17 PROSTALLED MAWWAY NOW-17 CLEANED AND REINSTALLE JAN-17 NOW-17 CLEANED AND REINSTALL SH-17 VACTORED AND VATER PLA JAN-17 CLEANED AND REINSTALL JAN-18 REPLACE CHEMICAL ROO JAM-18 INSTALLED LOANER BEA JAH-18 REPLACE DEFMICAL ROO JAH-18 INSTALLED LOANER BEA JAH-18 REPLACE DEFMICAL ROO JAH-18 INSTALLED LOANER BEA JAH-18 REPLACE DEFMICAL ROO JAH-18 INSTALLED LOANER BOOK JAH-18 INSTALLED LOANER SON SECURITY JAM-18 INSTALLED LOANER SON SECURITY JAH-18 REPLACE DEFMICAL ROO JAH-18 INSTALLED LOANER SON SECURITY JAH-18 REPLACE DEFMICAL ROO JAH-18 INSTALLED LOANER SON SECURITY JAH-18	N	COST
Jan-15 REPLACED HPT PRESSUR F6H-15 REPLACE VENT SCREEN (Apri-15 TIGHTENED WELL PHASE Jan-15 RESET SOFT START J Jan-16 REPLACED BOOSTER PLA Jan-16 REPLACED BOOSTER PLA Jan-16 REPLACED BOOSTER PLA JAN-16 REPLACED BOOSTER PLA OCH-15 CLEANED HPT F6H-16 REPAIRED WELL METER OCH-15 CLEANED HPT F6H-16 REPAIRED BOOSTER PLA JAN-16 REPLACED OVERLOAD BL NOW-16 ANNIAL WELL TEST NOW-16 REPLACED OVERLOAD BL DOCH-16 REPLACED OVERLOAD BL DOCH-16 REPLACED HPT PROBES JAN-17 PLAIED BP MOTOR F6H-17 REINSTALLED BP MOTOR F6H-17 REINSTALLED BP MOTOR SH-17 PROSTALLED MAWWAY NOW-17 CLEANED AND REINSTALLE JAN-17 NOW-17 CLEANED AND REINSTALL SH-17 VACTORED AND VATER PLA JAN-17 CLEANED AND REINSTALL JAN-18 REPLACE CHEMICAL ROO JAM-18 INSTALLED LOANER BEA JAH-18 REPLACE DEFMICAL ROO JAH-18 INSTALLED LOANER BEA JAH-18 REPLACE DEFMICAL ROO JAH-18 INSTALLED LOANER BEA JAH-18 REPLACE DEFMICAL ROO JAH-18 INSTALLED LOANER BOOK JAH-18 INSTALLED LOANER SON SECURITY JAM-18 INSTALLED LOANER SON SECURITY JAH-18 REPLACE DEFMICAL ROO JAH-18 INSTALLED LOANER SON SECURITY JAH-18 REPLACE DEFMICAL ROO JAH-18 INSTALLED LOANER SON SECURITY JAH-18	STEM STEM	\$1,321.
Feb-15 REPLACE VENT SCREEM A Apri-15 TIGHTENED WILL PHASE Jun-15 RESET SOFT START Jun-15 RESET SOFT START Jun-15 REPLACED WOSTER PUM Aug-15 REPLACED WELL MIDTOR Sq-16 REMOVED MANNAY OCH-16 REPLACED WELL MIDTOR Sq-16 REMOVED MANNAY OCH-16 REPLACED OFFER PUM NOW-15 REPLACED OFFER PUM NOW-15 REPLACED OFFER PUM NOW-16 PULLED BOOSTER PUM NOW-16 PULLED BOOSTER PUM Dec-16 DEWIRED AND WIRED B Dec-16 REPLACED HET PROBES JUN-16 PULLED BPZ MIDTOR F60-17 REINSTALLED MANNAY MAY-17 NIVESTIGATED GENERAT AUg-17 CHECKED IN WATER PLA May-17 WACTORED AND CLEANED Sq-17 REINSTALLED MANNAY NOW-18 INSTALLED MANNAY NOW-18 INSTALLED MANNAY F60-18 REPLACE HET MICH SCHOOL AUG-18 INSTALLED MANNAY F60-18 REPLACE CHEMICAL ROO Apr-18 INSTALLED LOANER BCA Apr-18 REPLACE DEMICAL TO NO SECURIT May-18 INSTALLED LOANER ROO Apr-18 INSTALLED LOANER STON SECURIT May-18 INSTALLED LOANER ST		\$716.
Apri-5 TIGHTENED WELL PHASE Jun-15 RESET SOFT START Jun-15 REPLACED BOOSTER PUM Jun-16 REPLACED WELL MOTOR Sq-16 REMOVED MANNAY OCH-50 CLEANED WELL MOTOR Sq-16 REMOVED MANNAY OCH-50 CLEANED HPT F60-16 REPLACED OVERLOAD BL Nov-16 ANNAL WELL TEST Nov-16 REPLACED OVERLOAD BL Nov-16 ANNAL WELL TEST Nov-16 PULLED BOOSTER PUMP De-16 DEWINED AND WINED BP De-16 REPLACED HPT PROBES Jun-17 PULLED BP MOTOR F60-17 REINSTALLED BP MOTOR F60-17 REINSTALLED BP MOTOR Sq-17 REINSTALLED BP MOTOR Sq-17 REINSTALLED MANWAY NOv-17 CLEANED AND REINSTALL Sq-17 VACTORED AND CLEANED F60-18 REPLACED HPT REINSTALLED ANNAWAY NOV-17 CLEANED AND REINSTALL Sq-17 VACTORED AND CLEANED F60-18 REPLACE OFFEN APPLACED SOLTS ON SECURITY May-18 INSTALLED LOANER BEA Apri-18 REPLACED SOLTS ON SECURITY May-18 INSTALLED LOANER BOOK APPLASED CONTROL TRO		\$523.
Jun-15 RESET SOFT START Jun-15 REPLACED WOSTER PUM Aug-15 REPLACED WELL MOTOR Sep-15 REMOVED MANNAY OCH-15 REPAIRED WELL MOTOR CH-15 CLEANED HIPT FAD-16 REPAIRED WELL METTER FAD-16 REPLACED WERL DETER AUG-16 REPLACED OVER LOSTER PUM AUG-16 REPLACED OVER LOST PUM De-16 DEWIRED AND WIRED BP De-16 DEWIRED AND WIRED BP De-16 DEWIRED AND WIRED BP De-16 REPLACED HIPT PROBES Jun-17 PULLED BP MOTOR F60-17 REINSTALLED BP MOTOR AUg-17 TO CHECKED IN WATER PLAM AUG-17 CHECKED IN WATER PLAM SEG-17 REINSTALLED MANWAY NOG-17 VACCTUBED AND CLEANED F60-18 INSTALLED MANWAY F60-18 REPLACE HEMICAL ROB AUG-18 INSTALLED MANWAY F60-18 REPLACE CHEMICAL ROB AUG-18 INSTALLED MANWAY F60-18 REPLACE DOWN TEMP W F60-18 REPLACE DOWN TEMP W F60-18 REPLACE DOWN TO NOSE CHEMICAL May-18 INSTALLED LOANER REA AUG-18 REPLACE DOWN TO NOSE CHEMICAL May-18 REPLACE DOWN TO NOSE CHEMICAL May-18 INSTALLED LOANER REA AUG-18 REPLACE DOWN TO NOSE CHEMICAL May-18 INSTALLED LOANER REA AUG-18 REPLACE DOWN TO NOSE CHEMICAL May-18 INSTALLED LOANER REA AUG-18 REPLACE DOWN TO NOSE CHEMICAL May-18 INSTALLED LOANER REA AUG-18 REPLACE DOWN TO NOSE CHEMICAL May-18 INSTALLED LOANER REA AUG-18 REPLACED BOXTS ON SECURIT		
Jun-15 REPLACED BOOSTER PUM AU9-15 REPLACED WELL MOTOR S99-15 REMOVED MANNAY O-1-15 REPARED WELL METER O-1-15 REPARED WELL METER O-1-15 REPARED WELL METER F69-16 REPAIRED BOOSTER PUMP Nov-16 ANNAL WELL TEST Nov-16 REPLACED OVERLOAD BL Nov-16 ANNAL WELL TEST Nov-16 PULLED BOOSTER PUMP D-10-16 DEWINED AND WIRED BP D-1-16 REPAIRED BP MOTOR S JOHN TO THE STATE OF THE STATE OF THE STATE NOV-16 ANNAL WELL TEST Nov-16 ANNAL WELL TEST Nov-16 PULLED BOOSTER PUMP J00-16 DEWINED AND MITOR S J00-16 DEWINED AND MITOR S J00-16 DEWINED AND MITOR S J00-17 REINSTALLED BP MOTOR S J00-17 NOVENTRAL BED SP MOTOR S J00-17 NOVENTRAL BED S J00-17 NOVENTRAL B J00-17 NOVE	00111120110110	\$1,287.
Aug-15 REPLACED WELL MOTOR Sp-15 REMOVED MANWAY OCH-15 REPAIRED WELL METTER COH-15 CLEANED HET F6-16 REPAIRED WELL METTER F6-16 REPAIRED BOOSTER PUM Now-16 REPLACED GENERATOR TRANSMITTER STATEMENT OF THE ANNUAL WELL TEST NOW-16 PULLED BOOSTER PUMP Doc-16 DEWIRED AND WINED BP Doc-16 REPLACED HET PROBES JB-17 PULLED BP MOTOR 3 Doc-16 REPLACED HET PROBES JB-17 PENISTALLED BP MOTOR F6-17 REINSTALLED BP MOTOR R9-17 REINSTALLED BP MOTOR TOWN-17 INVESTIGATED GENERAT AUG-17 CLEANED AND REINSTALL NOW-17 CLEANED AND REINSTALL PENISTALLED MANWAY NOW-17 CLEANED AND REINSTALL PENISTALLED MANWAY F6-18 REPLACE CHEMICAL ROD ACH-18 INSTALLED LOANER REPAAP-18 REPLACE DENIS ON SECURITY MB-18 REPLACED BOLTS	MP 2 BREAKER	\$5,977.
Sep-15 REMOVED MANWAY COL-15 REPAIRED WELL METER COL-15 CLEANED HET COL-15 CLEANED HET COL-15 CLEANED HET COL-16 CLEANED HET COL-16 CLEANED HET COL-16 CLEANED HET API-16 REPLACED OVERLOAD BL NO-16 ANNUAL WELL TEST NO-16 FULLED BOOSTER PUMP I DO-16 DEWINED AND WINED DO-16 REPAIRED BP MOTOR 3 DO-16 REPAIRED BP MOTOR 3 DO-16 REPAIRED BP MOTOR 3 F6D-17 REINSTALLED HET PROBES SEP-17 REINSTALLED BP MOTOR SEP-17 CHECKED IN WATER PLAN SEP-17 CHECKED IN WATER PLAN SEP-17 CHECKED IN WATER PLAN SEP-17 WASTALLED MANWAY NO-17 CLEANED AND REINSTALL F6D-18 INSTALLED MONTE TEMP F6D-18 INSTALLED MONTE REPEA API-18 INSTALLED LOANER BREA API-18 INSTALLED LOANER API-18 INSTALLE	Z DILLINGER	\$32,302.
Och-15 REPAIRED WELL METER OCH-15 CLEANED HPT F60-16 REPAIRED BOOSTER PUM Nov-15 REPLACED GENERATOR TRA April 6 REPLACED GOVERLOAD BL Nov-16 ANNULA WELL TEST Nov-16 ANNULA WELL TEST DOCH-16 DEWIRED AND WINED BP DOCH-16 REPLACED HOT PROBES JBM-17 PULLED BP MOTOR TOCH-17 REINSTALLED BP MOTOR Nov-17 NEINSTALLED BP MOTOR REPLACED HOT PROBES JBM-17 PENETSTALLED MANWAY NOV-17 CLEANED AND REINSTALL SOCIETY NOV-17 CLEANED AND REINSTALL F60-18 REPLACE CHEMICAL RODE April 8 REPLACE CHEMICAL RODE April 8 REPLACE CHEMICAL RODE April 8 REPLACE SON SECURITY MS-18 REPLACE DOCTROL TO SOL SECURITY MS-18 REPLACED BOOTS ON SECURITY		\$538.
Oct-15 CLEANED HPT Feb-16 REPAIRED BOOSTER PUM Nov-15 REPLACED GENERATOR TRA por-16 REPLACED OVERLOAD BL Nov-16 ANNUAL WELL TEST Nov-16 PULLED BOOSTER PUMP 1 Dec-16 DEWIRED AND WINED BP Dec-16 REPLACED HPT PROBES Jam-17 PULLED BP MOTOR 3 Dec-16 REPLACED HPT PROBES Jam-17 PULLED BP MOTOR 1 Reinstrukte BP MOTOR 1 Nov-17 CLEANED AND REINSTALL Sep-17 TREINSTALLED BM MOTOR NOV-17 CLEANED AND REINSTALL Sep-17 VACTORED AND CLEANED Feb-18 INSTALLED MONE TEMP V Feb-18 REPLACE CHEMICAL ROPA Apr-18 INSTALLED LOANER REA Apr-18 REPLACE DO SON SECURITY May-18 INSTALLED LOANER RER Apr-18 REPLACE DO SON SON SECURITY May-18 INSTALLED LOANER REA Apr-18 REPLACE DO SON SECURITY May-18 INSTALLED LOANER RORA Apr-18 REPLACE DO SON SECURITY May-18 INSTALLED LOANER RORA Apr-18 REPLACED BOLTS ON SECURITY May-18 INSTALLED LOANER RORA Apr-18 REPLACED BOLTS ON SECURITY May-18 INSTALLED LOANER RORA Apr-18 REPLACED BOLTS ON SECURITY		\$4,364.
Feb-16 REPAIRED BOOSTER PUM Nov1-15 REPLACED GENERATOR TRA APH-16 REPLACED OVERLOAD BL Nov1-16 ANNLA WELL TEST Nov1-16 ANNLA WELL TEST Nov1-16 PULLED BOOSTER UND Nov1-16 REPLACED HE NOTOR 3 Dec-16 REPLACED HE NOTOR 3 Dec-16 REPLACED HE PT PROBES Jam-17 PULLED BP MOTOR Feb-17 REINSTALLED BP MOTOR Nov1-17 NIVESTIGATED GENERAT AUg-17 CHECKED IN WATER PLAN SEP-17 NEINSTALLED MANWAY Nov1-17 CLEANED AND KENSTALLE SEP-17 NACTORED AND CLEANED Feb-18 REPLACE CHEMICAL ROD APH-18 INSTALLED LOANER BEA APH-18 REPLACE DECIS ON SECURIT May-18 INSTALLED LOANER BEA APH-18 REPLACE SOCIS ON SECURIT May-18 INSTALLED LOANER STON SECURIT		\$815.
NO-15 REPLACED GENERATOR TRA Apr-16 REPLACED OVERLOAD BL NO-16 ANNUAL WELL TEST NO-16 PULLED BOOSTER PUMP I Dec-16 DEWIRED AND WIRED BA Dec-16 REPLACED HET PROBES Jam-17 PULLED BP2 MOTOR 3 Dec-16 REPLACED HET PROBES Jam-17 PULLED BP2 MOTOR Feb-17 REINSTALLED BP MOTOR NO-17 REINSTALLED BP MOTOR NO-17 CELENALED BP MOTOR NO-17 CELENALED AND REINSTALL Sep-17 VACTORED AND CLEANEE Dec-18 INSTALLERMOVE TEMP W Feb-18 REPLACE CHEMICAL ROO JAM-18 INSTALLED LOANER BREA Apr-18 REPLACE DECIS ON SECURIT	P MOTOR 1	\$4,199.
Apr-16 REPLACED OVERLOAD BL Apr-16 REPLACED OVERLOAD BL Nov-16 ANNLA WELL TEST Nov-16 PULLED BOOSTER PUMP Nov-16 REPLACED HE NOTOR 3 Dec-16 REPLACED HE NOTOR 3 Dec-16 REPLACED HE NOTOR 3 Dec-16 REPLACED HE NOTOR 5 Rep-17 REINSTALLED BP MOTOR Ney-17 INVESTIGATED GENERAT Aug-17 CHECKED IN WATER PLAN Sep-17 REINSTALLED MAWNAY Nov-17 CLEANED AND REINSTALL Sep-17 VACTORED AND CLEANED Feb-18 REPLACE CHEMICAL ROO Apr-18 INSTALLED LOANER BEA Apr-18 REPLACE DECIS ON SECURIT May-18 INSTALLED LOANER BEA Apr-18 REPLACE SOCITS ON SECURIT May-18 INSTALLED LOANER STON SECURIT May-18 INSTALLED LOANER STON SECURIT		
NO-16 ANNUAL WELL TEST NO-16 PULLED BOOSTER PUMP I De-16 DEWIRED AND WIRED BY De-16 REPLACED HET PROBES De-16 REPLACED HET PROBES JB-17 PULLED BPZ MOTOR 3 De-16 REPLACED HET PROBES JB-17 PULLED BPZ MOTOR F6-17 REINSTALLED BP MOTOR AUG-17 OHECKED IN WATER PLAN SG-17 OHECKED IN WATER PLAN SG-17 VACTORED AND CLEANED SG-18 INSTALLERMOVE TEMP W F60-18 REPLACE CHEMICAL ROD JG-18 INSTALLED LOANE REA April 8 REPLACE DOLTS ON SECURIT May-18 PED-18 DE TO SON SECURIT MAY-18 PED-18 DE	OCK	\$1,039.
NO-16 PULLED BOOSTER PUMP I Do-16 DE WIRED AND WIRED AND WIRED DO-16 REPAIRED BY MOTOR 3 DO-16 REPAIRED BY MOTOR 3 DO-16 REPAIRED BY MOTOR 3 DO-16 REPAIRED BY MOTOR 4 DO-16 REPAIRED BY MOTOR 4 DO-16 REPAIRED BY MOTOR 4 DO-16 REPAIRED AND REPAIRED AND REPAIRED AND REINSTALL MAY 17 CHEANED AND REINSTALL SHAPED REINSTALL SHAPED AND REINSTALL SHAPED REINSTA		\$550.
Dec-16 REPAIRED BP MOTOR 3 Dec-16 REPLACED HPT PROBES Jan-17 PULLED BP2 MOTOR Feb-17 REINSTALLED BP MOTOR May-17 INVESTIGATED GENERATAN Sep-17 REINSTALLED BM MOTOR NOW-17 CLEANED AND REINSTALLE Sep-17 VACTORED AND CLEANEE Feb-18 INSTALLE MOTORED AND CLEANEE Feb-18 INSTALLE MOTORED AND CLEANEE API-18 REPLACE CHEMICAL ROOL Apr-18 INSTALLED LOANER FOR Apr-18 REPLACED BOLTS ON SECURIT May-18 PULLAGED BOLTS ON SECURIT May-18 PULLAGED BOLTS ON SECURIT May-18 PULLAGED BOLTS ON SECURIT	MOTOR 3	\$517.
Doc-16 REPLACED HIPT PROBES JAI-17 PILLED BP2 MOTOR F60-17 REINSTALLED BP MOTOR My-17 INVESTIGATED GENERAT AUG-17 CHECKED IN WATER PLAN SQ-17 REINSTALLED MANWAY NO-17 CLEANED AND REINSTALLED SQ-17 WATER PLAN SQ-17 WATER PLAN DE AND LENNED AND CLEANED AND LENNED SQ-17 WATER PLAN SQ-17 WATER PLAN SQ-17 WATER PLAN SQ-17 WATER SQ-17	MOTOR 3	\$1,493.
Jan-17 PULLEO BP2 MOTOR Feb-17 REINSTALLEO BP MOTOR May-17 INVESTIGATED GENERATO Sep-17 REINSTALLEO BANNAY Sep-17 REINSTALLEO MANNAY Sep-17 REINSTALLEO MANNAY Nov-17 CLEANED AND REINSTALL Sep-17 VACTOREO AND CLEANEE Feb-18 INSTALLERMOVE TEMP W Feb-18 REPLACE CHEMICAL ROOI Apr-18 INSTALLED LOANER ROOI Apr-18 INSTALLED LOANER ROSI Apr-18 REPLACED BOLTS ON SECURIT May-18 PURCHASED CONTROL TRA		\$5,696.
Feb-17 REINSTALLED BP MOTOR My-17 INVESTIGATED GENERATA My-17 CHECKED IN WATER PLAN Sep-17 REINSTALLED MANWAY NO-17 OLEANED AND CLEANED FEb-18 INSTALLE MANU CLEANED FEb-18 INSTALLE MODIC LEANED MY-18 REPLACE OHERMICAL ROOM FEM-18 INSTALLED LOANER BREA Apr-18 REPLACED BOLTS ON SECURIT My-18 PLANSED CONTROL TRANSMISSION OF THE NEW MY-18 PLANSED THE NEW		\$967.
Feb-17 REINSTALLED BP MOTOR My-17 INVESTIGATED GENERATA My-17 CHECKED IN WATER PLAN Sep-17 REINSTALLED MANWAY NO-17 OLEANED AND CLEANED FEb-18 INSTALLE MANU CLEANED FEb-18 INSTALLE MODIC LEANED MY-18 REPLACE OHERMICAL ROOM FEM-18 INSTALLED LOANER BREA Apr-18 REPLACED BOLTS ON SECURIT My-18 PLANSED CONTROL TRANSMISSION OF THE NEW MY-18 PLANSED THE NEW		\$1,196.
May-17 INVESTIGATED GENERATA Aug-17 CHECKED IN WATER PLAN Sep-17 REINSTALLED MANWAY NOv-17 CLEANED AND REINSTALL Sep-17 VACTORED AND CLEANED Feb-18 INSTALLREMOVE TEMP W. Feb-18 REPLACE CHEMICAL ROOI Apr-18 INSTALLED LOANER BREA Apr-18 REPLACED BOLTS ON SECURIT May-18 PUCHASED CONTROL TRA	1	\$3,631.
Aug-17 CHECKED IN WATER PLAN spp-17 REINSTALLED MANWAY Nov-17 CLEANED AND REINSTALL Spp-17 VACTORED AND CLEANED Feb-18 INSTALLREIMOVE TEMP W Feb-18 REPLACE CHEMICAL ROOJ Apr-18 INSTALLED LOANER BREA Apr-18 REPLACES BOLTS ON SECURIT May-18 PUCHASED CONTROL TRA May-18 PUCHASED CONTROL TRA		\$559.
Sep-17 REINSTALLED MANWAY NOv-17 CLEANED AND REINSTALL Sep-17 VACTORED AND CLEANED Feb-18 INSTALL/REMOVE TEMP W Feb-18 REPLACE CHEMICAL ROO Apr-18 INSTALLED LOANER BREA Apr-18 REPLACED BOLTS ON SECURIT May-18 PUCHASED CONTROL TRA May-18 PUCHASED CONTROL TRA		\$509.
Nov-17 CLEANED AND REINSTALL Sep-17 VACTORED AND CLEANED Feb-18 INSTALL/REMOVE TEMP W Feb-18 REPLACE CHEMICAL ROOI Apr-18 INSTALLED LOANER BREA Apr-18 REPLACED BOLTS ON SECURIT May-18 PUCHASED CONTROL TRA		\$615.
Sep-17 VACTORED AND CLEANED Feb-18 INSTALL/REMOVE TEMP W Feb-18 REPLACE CHEMICAL ROOI Apr-18 INSTALLED LOANER BREA Apr-18 REPLACED BOLTS ON SECURIT May-18 PUCHASED CONTROL TRA	MANWAY GST	
Feb-18 INSTALL/REMOVE TEMP W Feb-18 REPLACE CHEMICAL ROOI Apr-18 INSTALLED LOANER BREA Apr-18 REPLACED BOLTS ON SECURIT May-18 PUCHASED CONTROL TRA		\$3,995.
Feb-18 REPLACE CHEMICAL ROOI Apr-18 INSTALLED LOANER BREA Apr-18 REPLACED BOLTS ON SECURIT May-18 PUCHASED CONTROL TRA		\$577.
Apr-18 INSTALLED LOANER BREA Apr-18 REPLACED BOLTS ON SECURIT May-18 PUCHASED CONTROL TRA		\$716.
Apr-18 REPLACED BOLTS ON SECURIT May-18 PUCHASED CONTROL TRA		\$1,742.
May-18 PUCHASED CONTROL TRA		\$846.
May-18 REPLACED BOOSTER PUN	NSFORMER	\$4,790.
	MP 3 STARTER	\$4,232.
Aug-18 REPLACED SITE GLASS AT		\$736.
Sep-18 REPLACED BP MOTOR 1		\$5,992
Sep-18 REPAIR BP2		\$5,041.
Nov-18 REPLACED 12" GATE VALV	/F	\$3,749.
Dec-18 INSTALLED LEVEL TRANSI		\$1,146.
Jan-19 REINSTALLED MANWAY		\$1,063.
Feb-19 SET GST CONTROLS		\$612
Feb-19 REPLACED WELL MOTOR	CONTACTS	\$1,637.
Feb-19 PURCHASED AIR RELEASE		\$2,490.
Mar-19 REINSTALLED GST 2 MAN		\$859.
Mar-19 GLEANED GST 2		\$4,950.
Apr-19 CLEANED AIR RELEASE V	AI VF	\$951.
May-19 REPLACED TIMER		\$1,015.
Jun-19 REPLACED BLEACH PUMP		\$2,400.
Jun-19 REPLACED LEAKING BLEA		\$617.
Jul-19 INSTALLED BACKUP BLEA		\$2,400.
Jul-19 INSTALLED BACKUP BLEA		\$2,400.
Jun-19 ADJUSTED MILTRONIICS		\$1,123.
Nov-19 REPAIR AIR REI FASE VAI	VF	\$543.
Jan-20 REPAIRED LIGHTS/SECUR		\$840.
Feb-20 REPAIRED AIR RELEASE V		\$3,462
Mar-20 REPLACED BLEACH PUMP		\$873.
Mar-20 INSTALL SURGE PROTECT	TURE	\$2,964
Mar-20 REPAIR LIGHTS	TUBE	
Mar-20 REPLACED GST LEVEL GA	TUBE	
Apr-20 REPLACED GENERATOR B	TION	\$1,576.
Apr-20 REPLACED LED LIGHTS	TION	\$1,576. \$3,365.
	TION	\$1,576. \$3,365. \$698.
TOTAL	TION	\$1,576. \$3,365. \$698. \$1,452.

	LIFT STATION #1	
REPAIR		
DATE	DESCRIPTION	COST
Jan-15	INSTALLED SECURITY SYSTEM	\$1,288.0
Jan-15	REPLACED GENERATOR BATTERIES	\$667.0
Jan-15	RESET GENERATOR ANNUCIATOR	\$610.5
	RESET LIFT PUMP 3	\$1,482.4
Jan-16	MONITORED LIFT STATION	\$3,005.9
	FABRICATED PANEL	\$830.6
	INSTALLED BATTERY CHARGER	\$555.1
	DERAGGED LIFT PUMPS	\$2,080.8
	REPLACED NATURAL GAS LINE	\$1,130.4
	MODIFIED CHECK VALVE	\$756.5
	REINSTALLED LP3	\$1,629.1
	CLEANED LIFT STATION	\$28,429.5
	CLEANED LP 1	\$1,402.6
	CLEANED BOTH LPS	\$2,012.4
	PURCHASE LIFT PUMPS	\$85,987.5
	PULL AND CLEAN LIFT PUMPS	\$1,903.7
-	INSTALL LP 3	\$1,280.7
	REPLACED BREAKERS AND OVERLOADS	\$6,292.4
	PULL AND CLEAN LP 1 AND 2	\$918.1
	CLEANED LIFT STATION AFTER HURRICANE	
	REPLACED RELAYS	\$601.4
	REPLACED VENT	\$2,133.5
	REPLACED GENERATOR BATTERIES	\$1,091.7
	PULLED AND CLEANED LIFT PUMPS	\$1,112.3
	PULLED AND CLEANED LIFT PUMPS	\$847.7
	PULLED AND CLEANED LIFT PUMPS	\$955.0
	REAPRIED GUIDE RAILS	\$1,067.0
	PULL LP2	\$1,102.0
	REPLACE DAMPENER	\$916.2
	CLEANED LIFT STATION	\$5,459.6
	REPLACED SURGE PROTECTION INSTALLED CONTROL PANEL EXHAUST FAN	\$1,088.4 \$2,303.9
	REPAIRED RAILS	\$2,661.1
	INSTALLED SOFT START	\$2,792.4
	REPAIRED LIFT PUMP 2	\$17.500.5
	WIRED IN AND TESTED LP2	\$566.8
	PULLED LP 1	\$989.5
	PURCHASED GUIDE RAIL BRACKET	\$825.0
	REPAIRED LP 1	\$18,168.4
	REPAIRED LP 1 REPAIRED MIXER PUMPS	\$1.531.6
	PULL LP 3	\$516.4
	CLEANED LIFT STATION DUE TO GREASE	\$25.808.1
	REPLACED GENERATOR BATTERIES	\$643.6
	REPLACED LP3 CONTACTS	\$1.722.8
	PULL LP 2	\$1,053.7
	WIRE IN AND TEST LP2	\$1,071.0
	PICK UP/DELIVER MIXERS	\$536.0
	REPAIRED LP2 CHECK VALVE	\$2,761.3
	ADDITIONAL LS CLEANING	\$6,068.0
	REPAIRED GUIDE RAIL	\$5.824.5
	REPLACE AUTO DIALER KEYPAD	\$1,622.7
	PURCHASED/INSTALLED MIXERS	\$22,241.9
	CLEANED LIFT PUMPS	\$1,176.3
Apr-20	REPAIRED 2" AIR RELEASE VALVE	\$509.1
	DEWIRED LP 1	\$1,186.2
May-20	PULL AND CLEAN LP 1 AND 2	\$1,182.9
May-20	INSTALL SPARE LP	\$1,075.1
Jun-20	CLEANED CHECK VALVE 1	\$1,279.0
		\$291,940.9

DEDAID	LIFT STATION #2	
REPAIR DATE	DESCRIPTION	COST
Apr-16 DE	RAGGED PUMPS	\$1,392.91
Mar-17 IN	STALLED NEW CABLE HOLDERS	\$1,073.97
May-17 Cl	EANED LIFT STATION	\$859.60
Jul-17 NO	POWER/TRANSFER SWITCH GLITCH	\$1,463.09
Oct-17 Cl	EANED ATS AFTER HURRICANE	\$582.88
Apr-18 Pl	JLLED LP3	\$715.18
Jun-18 RE	PLACED LP3	\$12,164.02
Jun-18 Cl	EANED LIFT STATION	\$2,246.24
Sep-18 RE	PLACED GENERATOR	\$37,950.00
	PLACED LP2 IMPELLER	\$3,968.13
	PLACED LP1 IMPELLER	\$3,982.48
	PLACED LP 1 HANDLE	\$715.74
	EANED LIFT STATION	\$2,020.88
	JLL AND CLEAN LP1	\$563.98
Dec-19 UF	PDATE DIALER	\$537.73
TO	DTAL	\$70,236.83

	LIFT STATION #3	
REPAIR DATE	DESCRIPTION	COST
DATE	DESCRIPTION	COST
Jan-15 INSTA	LLED SECURITY SYSTEM	\$1,311.01
Feb-15 REPL	ACED CONTACTS ATS	\$649.23
Nov-15 REPA		\$5,357.65
Mar-16 REPA		\$534.60
Oct-16 CLEAI		\$875.36
	NED LIFT STATION	\$803.15
	ED AND INSPECT LP3	\$550.62
	ED AND CLEANED LP3	\$680.32
	ACED POWER SUPPLY	\$1,224.58
	ACED MERCOID SWITCH SSED PUMP SET POINTS	\$569.33 \$709.56
	ACED AUTO DIALER	\$2,277,96
Apr-18 REPL		\$5.081.63
	RED LP2 SET UP BYPASS	\$656.50
	RNED RENTAL BYPASS PUMP	\$811.00
	ORED LIFT STATION	\$1,932.74
	ACED GENERATOR	\$37,950.00
	ACED FLOODED EQUIPMENT	\$8,500.00
Apr-19 REPL	ACED AIR CELL	\$733.86
May-19 CLEAI	NED LIFT STATION	\$1,428.43
TOTA	L	\$72,637.53

DATE SENDING CORPORT CONTROL 1 1 1 1 1 1 1 1 1 1 1 1 1 1 1 1 1 1 1	WATER LINE REPAIRS		Dec-16 7501 FM 1960 EAST - C	\$23,597.73
Auto-19 March Control Contro	REPAIR DATE ADDRESS	COST	Jan-17 20266 IVY POINT - C	\$2,046.02 \$2,705.39
March Marc		\$4,328.75 \$1,862.50	Mar-17 8319 LAUREL LEAF - C	\$735.54 \$4,390.59 \$2,341.45
March 2007 A PROCESSED ADDRESS	Feb-15 W LAKE HOUSTON; FM 1960 Feb-15 20350 ALLEGRO SHORES - I	\$1,736.47 \$1,148.67	Mar-17 8739 PINES PLACE - C	\$6,007.08 \$2,120.55
June 19 200 June 19 20	Mar-15 8338 ATASCOCITA LAKE WAY - C Mar-15 8406 ATASCOCITA LAKE WAY - C	\$2,491.30	May-17 8619 PINES PLACE - C	\$2,603.08 \$2,353.85
June 19 200 June 19 20	Jun-15 21222 ATASCOCITA PLACE - I Jun-15 PINE ECHO; PINE SHORES - C Jun-15 KINGS RIVER: ATASCOCITA SHORES -	\$4 643 85	May-17 20335 ACAPULCO COVE - I May-17 8323 LAUREL LEAF - C May-17 7815 MAGNOI IA COVE CT	\$2,286.13 \$3,258.79 \$2,803.37
June 20 200 A PROCESS COVER - C. 19.25 A PROCESS OF THE CONTROLLERS - C. 19.27 A PROCESS OF THE COLUMN AND THE COLUMN ASSESSMENT OF THE COLUMN ASS	Jun-15 7803 LAKE MIST - C Jun-15 20422 PERRYOAK - C	\$57,350.34 \$3,480.62	Jun-17 8750 FM 1960 E Jun-17 8811 PINE SHORES DR	\$913.13 \$768.65
Judio CLEMEN AND OFFERS TO DESCRIPTION AND THE STATE OF T	Jun-15 20315 ARROW COVE - C	\$3,915.68	Jun-17 8735 PINES PLACE DR - C	\$2,153.64 \$3,545.23
Judic 1987 THRECHUSTER C. 9 19.00.18 19.00.1	Jul-15 20339 ATASCOCITA SHORES - C	\$6,434.08	Jun-17 7411 FM 1960 E Jul-17 20323 SUNNY SHORES - I Jul-17 REPAIRED 7 COMMERCIAL METERS	\$1,692.04 \$1,118.25 \$2,794.00
### April 1987 HIGHERY COOL C	Jul-15 19611 PINE CLUSTER - C Sep-15 7903 DEATON - C	\$1,263.90 \$2,727.43	Jul-17 REPAIRED 5 COMMERCIAL METERS May-17 MATERIALS FOR 16 VALVES	\$577.50 \$17,811.55
0-5-15 2009 AT AGEOGRA FLAGE 0-15 7200 HAREF TOREST - C 0-15 7200 HAREF TOR	Aug-15 19711 HURSTWOOD - C	\$993.98	Jul-17 7915 DEATON - I	\$11,438.22 \$999.10
0.45 709 ABSET FOREET - 0 0.45 709 ABSET FOREET - 0 1.5 134 64 0 1.5 14 12 12 14 12 14 14 14 14 14 14 14 14 14 14 14 14 14	Oct-15 20206 ATASCOCITA LAKE	\$1,366.75	Aug-17 20310 Arrow Cove Dr	\$955.98 \$1,036.75 \$10,216.71
0.45 0004 AGEOGRA SPORES - C 0.45 0004 AGEOGR	Oct-15 7802 HURST FOREST - C Aug-15 8315 SHORE GROVE - C	\$1,788.86 \$514.21	Sep-17 8026 SEVENTEENTH GREEN - I Sep-17 7807 CHERRY PLACE CT - C	\$2,266.92 \$9,872.10
\$4 - 150 SEP CONTROLL OF SEP C	Oct-15 20543 ATASCOCITA SHORES - C Oct-15 8723 PINES PLACE - C	\$3,747.85	Oct-17 8930 SHORE VIEW - C Oct-17 8723 PINES PLACE - C	\$1,493.69 \$2,539.85
0-19 779 INSERT FOREST - C 19-19 19 77 INSERT FOREST - C 19-19 19 78 INSERT FOREST - C 19-19 19 19 19 19 19 19 19 19 19 19 19 19 1	Sep-15 20310 SPOONWOOD - C	\$11,368.97	Oct-17 8030 TWELFTH FARWAY - C Oct-17 20422 WOODSONG - C Oct-17 19611 PINE FCHO - C	\$3,143.95 \$1,668.37 \$7,316.28
0-0-19 1900 AUTION CRIES - C 0-15 1900 AUTION CR	Oct-15 7710 HURST FOREST - C Oct-15 8906 SHOREVIEW - I	\$4,325.73 \$1,691.54	Oct-17 20510 PERRYOAK - C Jul-17 8300 FM 1960 METER	\$1,507.52 \$9,362.10
0.415 ESPARROVAL PRODUCT A SUPPLIES CONTROLLED TO STATE OF THE STATE O	Oct-15 19607 AUTUMN CREEK - C Oct-15 8331 LAUREL LEAF - C	\$3,068.52	Oct-17 8410 BUNKER BEND - C	\$2,079.00 \$2,578.62
0.415 (1995) RESPETIVOCO - C	Oct-15 6300 FM 1960 Oct-15 20319 ATASCOCITA SHORES	\$5,442.06	Dec-17 KINGS PARKWAY - HYDRANT - Dec-17 ATASCA OAKS - HYDRANT	\$2,139.33 \$748.31
0-45 SEA MARIES COVE - C	Oct-15 19606 HURSTWOOD - C Oct-15 7807 BEAVER LAKE - C	\$2,863.62 \$6,303.04	Dec-17 ATASCA OAKS/KINGS PARKWAY - HYDRANTS Dec-17 8423 REBAWOOD - C	\$3,731.55 \$4,573.32
0.415 9700 SWEET FOREST - C 91 91 92 98 91 91 92	Oct-15 8218 AMBER COVE - C	\$1,171.50	Jan-18 8010 REBAWOOD - C	\$2,359.29 \$3,666.96
No-15 1995 GAMBEL GAY- C 19.15 GAUSE C AVEC C 19.15 GAUSE C AVEC C 19.15 GAUSE C 19.15	Oct-15 19703 SWEET FOREST - C	\$1,919.39	Jan-18 20015 LEGEND OAKS - C	\$3,448.57 \$2,375.25
Mon-19 2039 ALLEGRO SIMPERS - C 39 .845.79 Mon-19 2019 MARCAL BEND - C 39 .846.79 Mon-19 2019 MARCACOLA BE	Nov-15 19515 GAMBLE OAK - C Nov-15 20006 LEGEND OAK - C	\$1,568.42 \$4.049.35	Feb-18 8118 PINE GREEN - C Feb-18 8603 SUMMIT PINES - C	\$3,106.23 \$2.019.63
Jun 19 2015 AMERICOVE - I PROVINY - I SUBJOOD APPENDENCE - C SUBJOOD	Nov-15 20339 ALLEGRO SHORES - C Dec-15 20411 PERRYOAK - I	\$4,935.76 \$1,902.17	Mar-18 8338 ATASCOCITA LAKE WAY - C Mar-18 8731 PINES PLACE - C	\$4,431.94 \$3,431.57
Due 15 DUIS ATASCOCITA PROPES - 1 JULY 15 DUIS ATASCOCITA PROPES	Jan-16 8218 AMBER COVE - I Nov-15 20014 EIGHTEENTH FAIRWAY - I	\$1,903.00	Apr-18 20503 ATASCOCITA SHORES - C Apr-18 8019 REBAWOOD - C	\$8,804.99 \$6,436.23 \$2,935.94
Jun-18 S011 SWEET GOAR FOREST - C S.2.02.58 Applies SWEET GOAR FOREST - C S.5.60 Applies SWEET TRAIL - C	Dec-15 20115 ATASCOCITA SHORES - I Jan-16 8007 SEVENTEENTH GREEN - C	\$4,903.00 \$2,936.31	Apr-18 8331 LAUREL LEAF - C	\$1,522.39 \$1,130.34
Fig. 19 2001 MARCIAL GLEN. C	Nov-15 8602 PINE SHORES - I	\$2,102.09	Apr-18 20419 SPOONWOOD - C Apr-18 7814 TWELFTH FAIRWAY - C	\$3,145.69 \$4,227.35
Fig. 18 8003 HUNST FOREST - C	Feb-16 8230 MAGNOLIA GLEN - C	\$1,959.73	May-18 19520 PINEHURST TRAIL - C	\$3,541.21 \$6,334.31 \$3,150.28
Ma-19 2003 ARBER DAYS - C	Feb-16 8003 HURST FOREST - C Nov-15 20010 EIGHTEENTH FAIRWAY - I	\$4,834.19 \$3,280.48	May-18 20502 RIVERSIDE PINES - I Jun-18 20007 PINEHURST BEND - I	\$1,923.14 \$2,164.48
Ma-19 1999 GAMBLE CAM-C C S 4442-59 Juli-19 6729 PHISS PLACE -1 S 5405-75 May-16 8022 SHOREGROVE -1 S 5405-75 May-16 8022 SHOREGROVE -1 S 5405-75 May-16 8022 SHOREGROVE -1 S 5405-75 May-16 2022 ARROYN COVE - C S 5208-62 Juli-19 6729 PHISS PLACE - C S 5208-62 Ju	Mar-16 20315A SUNNY SHORES - C	\$3,048.30	Jun-18 8710 FM 1960	\$1,868.61 \$4,686.21
Apr-16 1972 SWEET FOREST - I May-16 2022 SHERREROYE - I STR. 40 May-16 2022 SHERREROYE - I STR. 40 May-16 2022 SHERREROYE - I STR. 40 May-16 2022 SHERREROYE - C SS. 44-10 May-16 2022 SHERREROYE - C SS. 44-10 Apr-16 2020 APR-10 APR-	Mar-16 19619 GAMBLE OAK - C Apr-16 8202 SHOREGROVE - C	\$2,444.82 \$3,442.58 \$1.601.23	Jun-18 20263 ATASCOCITA SHORES - I Jun-18 8735 PINES PLACE - I Jun-18 8734 PINES PLACE - C	\$1,389.46 \$2,538.19
May-16 2003 PREHIST PLACE - C	Apr-16 19726 SWEET FOREST - I May-16 8322 SHOREGROVE - I	\$940.57 \$716.40	Jun-18 8750 FM 1960 E Aug-18 20019 SWEETGUM FOREST - I	\$778.31 \$3,458.34
May-18 2222 ATASCOCITA PINES - C 35.025 1 Jul-19 18022 ARMAN COVER - C 35.025 1 Jul-19 18022 AUTUMN CREEK - C 35.025 1 Jul-19 18023 AUTUMN CREEK - C 35.025 1 Jul-19 18025 AUTUMN CREEK - C 35.025 1 Jul-19 18027 AUT	May-16 20323 ATASCOCITA SHORES - C	\$3,146.90	Aug-18 8731 PINES PLACE - C	\$7,779.47 \$2,620.43
Ju-18 BIS SEVENTEENTH GREEN - C	May-16 21222 ATASCOCITA PINES - C	\$1,603.25	Aug-18 20607 ATASCOCITA SHORES - C	\$4,672.74 \$1,502.12 \$2,125.90
Jul-19 BIST NEMPC -1 Jul-19 BIST NEMPC PLACE CT -1 Jul-19 BIST NEMPC PLACE CT -1 Jul-19 BIST ALTUMN CREEK - C Aug-18 207 AD THE CUP - 1 SUBJECT STATE OF THE CUP	Jul-16 8015 SEVENTEENTH GREEN - C Jul-16 19623 AUTUMN CREEK - C	\$2,039.37 \$7,138.91	Aug-18 ATASCOCITA SHORES Aug-18 8306 BUNKER BEND - C	\$12,704.48 \$2,266.60
Jul-19 1897 AUTUMN CREEK - C 32,703.02 Aug-19 23374 ACREA COCO TO SHORES - I 53,725.06 Aug-19 23374 ACREA COCO TO SHORES - I 53,726.76 Sup-19 8996 SHOREVIEW - I 51,115.74 Sup-18 8232 PINES PLACE - C 51,327 Sup-18 9905 SHOREVIEW - I 51,115.74 Sup-18 8232 PINES PLACE - C 51,327 Sup-18 9905 SHOREVIEW - I 51,115.74 Sup-18 8232 PINES PLACE - C 51,327 Sup-18 9905 SHOREVIEW - I 51,115.74 Sup-18 8232 PINES PLACE - C 51,327 Sup-18 9905 SHOREVIEW - I 53,078.77 Sup-18 8232 PINES PLACE - C 53,078.78 Sup-18 9905 SUP-18 PLACE - C 54,723.79 Sup-18 8334 PLACE - C 54,723.79	Jul-16 19511 NEHOC - I	\$1,042.55	Son 19 20227 ACAPLII CO COVE - C	\$2,579.92 \$4,867.77
Aug-16 2707 PMC CUP - 1	May-16 7815 LAKE MIST COURT - I Jul-16 19507 AUTUMN CREEK - C	\$6,193.83 \$2,703.02	Sep-18 8222 AMBER COVE - C Sep-18 8615 SUMMIT PINES - C Oct-18 8519 REBAWOOD - C	\$4,297.22 \$756.73 \$4,589.81
Sup-16 8823 PNOREVIEW - I SUP-16 8822 PNORES PLACE - C SUP-16 9821 PNORES PLACE - C SUP-16 9823 PNORE PLACE - C SUP-16 9823	Aug-16 20347 ACAPULCO COVE - C Aug-16 7707 PINE CUP - I	\$3,782.50 \$1,962.85	Oct-18 20330 ATASCOCITA SHORES - I Oct-18 20320 ATSCOCITA SHORES - C	\$5,149.74 \$5,654.12
0c-16 8 915 PINE GREEN - C 0c-16 2013 MAGNOLIA BERID - C 3.58 77.02 Mov-16 2015 PINE RIVER THE ARRWAY - C Nov-16 2015 PINE RIVER THE ARRWAY - C No	Sep. 16 8319 SHOREVIEW - I	\$1,115.74	Jan-19 20323 ALLEGRO SHORES - C	\$3,281.84 \$1,426.55 \$3,133.26
0c-1-6 822 PMCREGROVE - 1 0c-1-6 822 PMCREGROVE - 1 0c-1-6 822 PMCREGROVE - 1 0c-1-6 822 PMCRETH PARIACE - C 0c-1-6 822 PMCRETH PARIACE - C 1 82.46 66 1 82.47 MCRETH PARIACE - C 1 82.46 66 1 82.47 MCRETH PARIACE - C 1 82.46 66 1 82.47 MCRETH PARIACE - C 1 82.46 66 1 82.47 MCRETH PARIACE - C 1 82.46 66 1 82.47 MCRETH PARIACE - C 1 82.46 66 1 82.47 MCRETH PARIACE - C 1 82.46 66 1 82.47 MCRETH PARIACE - C 1 82.46 67 1 82.47 MCRETH PARIACE - C 1 82.46 MCRETH PARIACE - C 1 82.40 MCRETH PARIACE - C 2 82.40 MCRETH PARIACE - C 2 82.40 MCRETH PARIACE - C 2 82.40 MCRETH PARIACE - C 3 82.40 MCRETH PARIACE - C 4 82.40 MCRET	Oct-16 8115 PINE GREEN - C	\$1,015.41	Jan-19 20526 PERRYOAK - C	\$4,308.30 \$4,679.65
Ce-16 6725 ATASCOCITA ROAD - C Nov-16 8010 TWELETH FARRWAY - C \$3,400.30 Nov-16 18916 SWIEETGUIM FOREST - C \$2,748.21 Mar-19 18916 SWIEETGUIM FOREST - C \$3,400.30 Mar-19 18915 ATASCO CANG - C \$3,535 Nov-16 8911 FINE GREEN - C S2,094.02 Nov-16 8911 FINE GREEN - C S2,094.03 Nov-16 8911 FINE GREEN - C S2,094.	Oct-16 20103 MAGNOLIA BEND - C Oct-16 8322 SHOREGROVE - I	\$3,567.03 \$2,416.66	Jan-19 20515 RIVERSIDE PINES - C Dec-18 18918 TOWN CENTER - C	\$2,197.77 \$8,337.57
Nov-16 9910 TWELTTH FAIRWAY - C Nov-16 19918 SWEETGUM FOREST - C Nov-16 20015 MAGNOLIA BEND - 1 Nov-16 6025 FM 1900 EAST - C Nov-16	Nov-16 8122 TWELFTH FAIRWAY - C Nov-16 20018 PINEHURST PLACE - C Oct-16 6725 ATASCOCITA ROAD - C	\$969.47	Feb-19 8523 ATSCOCTIA LAKE - I Feb-19 6909 ATASCOCITA RD - I Mar-19 8510 PINES PI ACE - C	\$2,681.76 \$4,981.66 \$2,932.66
Nov-16 8815 PM 1980 EAST - C Nov-16 8115 PM GREEN - C Nov-16 8115 PM GREEN - C Nov-16 8115 PM GREEN - C Nov-16 910 SEVENTEENTH GREEN - C S 4,720.61 Apr-18 8234 ATASCOCTA LAKE WAY - 1 Apr-18 9234 ATASCOCTA LAKE WAY - C Nov-16 20334 CALLEGRO SHORES - C S 4,723.76 May-18 8306 ATASCOCTA LAKE WAY - C Nov-16 2034 ALLEGRO SHORES - C Nov-16 2034 ATASCOCTA LAKE WAY - C Nov-16 2034 ATASCOCTA RAKE WAY - C Nov-16 2034 ATASCOCTA SHORES - I Nov-16 2034 ATASCOCTA RAKE WAY - C Nov-16 2034 ATASCOCTA RAKE WAY - C Nov-16 2034 ATASCOCTA SHORES - I Nov-16 2034 ATASCOCTA RAKE WAY - C N	Nov-16 8010 TWELFTH FAIRWAY - C Nov-16 19918 SWEETGUM FOREST - C		Mar-19 19511 SHOREVIEW - I Mar-19 18915 ATASCA OAKS - C	\$2,347.55 \$767.27
Deo-16 7910 SEVENTEENTH GREEN - C Deo-16 20314 ACAPULCO COVE - C S 4,563.77 Deo-16 20314 CALLEGRO SHORES - C S 4,723.76 May-19 8309 ACAPULCO COVE - 1 S,268 May-19 8309 ACAPULCO COVE - 1 S,276 May-19 8309 ACAPULCO COVE - 1	Nov-16 6626 FM 1960 EAST - C	\$3,515,75	Mar-19 8247 MAGNOLIA GLEN - I	\$3,399.42 \$1,271.55
Dec-16 20042 ALLEGRO SHORES - C Jan-17 78 140 PRIVINEST TRAIL - C Jan-17 78 140 PRIVINEST TRAIL - C Jan-17 78 140 PRIVINEST TRAIL - C Jan-18 22,468.99 Jan-17 78 140 PRIVINEST TRAIL - C Jan-18 22,468.99 Jan-19 77 141 PRIVINE CUP - C Jan-18 77 141 PRIVINE CUP - C Jan-19 78 141 PRIVINES PLACE - C Jan-19 8307 LAUREL LEAF - I Jan-19 8309 PRIVINES PLACE - C Aug-19 8314 PRIVINES PLACE - C Aug-19 8310 PRIVINES PLACE - C C C-19 19 10 133 SWEETCUM FOREST - I C-19 12 2020 ATASCOCITA SHORES - I C-19 12 2020 ATASCOCITA CARE - C C-19 19 10 15 16 16 16 16 16 16 16 16 16 16 16 16 16	Dec-16 7910 SEVENTEENTH GREEN - C	\$4,720.61	Apr-19 KINGS PARKWAY;FM 1960	\$5,779.41 \$4,448.37 \$2,789.52
Jun-19 8019 SEVENTENTH GREEN - C Jun-19 20007 EIGHTEENTH FARWAY - I Jun-19 6003 ATASCOCTA ROAD - I Jun-19 6003 ATASCOCTA ROAD - I Jun-19 6003 ATASCOCTA ROAD - I Jun-19 7211 ATASCOCTA ROAD - I Jun-19 7225 FM 1900 - C Jun-19 7225 FM 1900 - C Jun-19 7225 FM 1900 - C Aug-19 8300 FM 1900 - C C-0-19 1900 FM 1900 - C C-0-19 1900 FM 1900 - C C-0-19 1900 SWEETLIH FAIRWAY - C C-0-19 1900 SWEETLIH FAIRWAY - C C-19 1900 SWEETLIH FAIRWAY - C S-19 1900 SWEETLIH FAIRWAY - C	Dec-16 20342 ALLEGRO SHORES - C Jan-17 7514 PINEHURST TRAIL - C	\$4,723.76 \$2,468.99	May-19 8346 ATASCOCITA LAKE WAY - C May-19 DISTRICT AREA - METER TESTING	\$4,363.14 \$12,111.00
Jun-19 7211 ATASCOCITA ROAD -1 S176 Jun-19 6807 LAUREL LEAF -1 32,985 Jun-19 6807 LAUREL LEAF -1 31,927 Jun-19 6807 LAUREL LEAF -1 32,938 Jun-19 6807 LAUREL LEAF -1 32,938 Jun-19 6807 LAUREL LAUR	Jan-17 8406 ATASCOCITA LAKE WAY - C	\$2,094.11	Jun-19 8019 SEVENTEENTH GREEN - C	\$3,314.00 \$8,023.69
Jun-19 8307 LAUREL LEAF - 1 \$2,885 Jul-19 8419 PIRE SIONES - C \$5,086 AUG-19 8300 FM 1980 - C \$1,026 AUG-19 8300 FM 1980 - C \$1,026 AUG-19 8300 FM 1980 - C \$1,026 AUG-19 8310 FM 1980 - C \$1,026 AUG-19 8310 FM 1980 - C \$1,026 AUG-19 8300 FM 1980 - C \$3,086 Significant FOR SIONES - C \$1,026 AUG-19 8300 FM 1980 - C \$3,086 Significant FOR SIONES - C \$1,026 CO-19 20403 WCODSONG - I \$1,115 CO-19 20700 ATASCOCITA SHORES - I \$1,115 CO-19 100 SIONES - C \$1,000 CO-19 PINES PLACE - C \$3,246 CO-19 18514 SANDY SHORES - C \$3,247 CO-19 18514 SANDY SHORES - C \$3,248 CO-19 18514 SANDY SHORES - C \$3,349 Jun-20 20415 WCODSONG - I \$2,27 Jun-20 8138 BUNKER BEND - C \$3,333 Jun-20 8124 PINES PLACE - C \$3,349 Jun-20 8124 PINES PLACE -			Jun-19 7211 ATASCOCITA ROAD - I	\$2,741.94 \$676.47 \$1,401.13
Jul-19 8419 PINE SPIGRES - C Jul-19 KINDRES PARKWAY FV - C 3.244 Aug-18 8502 FM 1980 - C 3.3.212 Aug-18 8502 FM 1980 - C 3.3.222 Aug-18 8742 TMBRE FM - C 3.424 Aug-18 8300 FM 1980 - I 3.424 3.429 8740 FMB FM - C 3.424 3.42			Jun-19 8307 LAUREL LEAF - I Jul-19 7525 FM 1960 - I	\$2,899.79 \$2,832.29
Aug-19 8300 FM 1980 - C \$1,322 Aug-19 8747 MINER VEW - C \$1,044 Aug-19 8614 PINES PLACE - C \$1,044 Aug-19 8614 PINES PLACE - C \$1,044 Aug-19 8610 FM 1980 - LI FAIRWAY - I \$3,094 Aug-19 8600 FM 1980 - LI FAIRWAY - I \$3,094 Sep-19 8600 PINES PLACE - C \$5,175 Coc-19 1970 SWEETCHM FOREST - I \$1,466 Coc-19 20403 WOODSONG - I \$1,077 Coc-19 8060 FMFETTH FAIRWAY - C \$4,166 Coc-19 20700 ATASCOCTA SHORES - I \$3,176 Coc-19 19700 ATASCOCTA SHORES - I \$3,176 Coc-19 1980 PINES CULSTER - C \$3,705 Coc-19 1980 PINE CULSTER - C \$2,705 Coc-19 PINES PLACE - C \$2,705 Coc-19 PINES PLACE - C \$2,705 Coc-19 PINES PLACE - C \$3,206 Coc-19 20208 FW POINT - C \$3,206 Coc-19 20208 FW POINT - C \$3,206 Coc-19 20208 FW POINT - C \$3,206 Coc-19 20204 ATASCOCTA FACE WAS - C \$3,404 Jan-20 20415 WOODSONG - I \$2,376 Jan-20 8193 ATSCOCTA FACE WAS - C \$3,404 Jan-20 20415 WOODSONG - I \$2,376 Jan-20 8193 ATSCOCTA FACE WAS - C \$3,304 Jan-20 8247 FM SONGLA GUEN - I \$3,304 Jan-20 8247 PINES PLACE - C \$3,304 Jan-20 8277 PINES PLACE - C \$3,305 Jan-20 8287 PINES PLACE - C \$3,305 Jan-20 8297 PINES PLACE - C \$3,305 Jan-20 8297 PINES PLACE - C \$3,305 Jan-20 8297 PINES PL			Jul-19 8419 PINE SHORES - C Jul-19 KINGS PARKWAY FV - C	\$5,084.61 \$2,641.50
Aug-19 8514 PINES PLACE - C			Aug-19 8300 FM 1960 - C Aug-19 8742 TIMBER VIEW - C	\$3,212.52 \$1,322.76 \$10,641.36
Aug-19 8300 FM 1980 - I \$3,396 Sep-19 860 FMS PLACE - C \$5,175 Oct-19 19703 SWEET CLM FOREST - I \$1,467 Oct-19 20703 WCODSONG - I \$1,467 Oct-19 20700 ATASCOCITA SHORES - I Oct-19 20720 ATASCOCITA SHORES - I Oct-19 20220 ATASCOCITA LAKE - C \$1,947 Oct-19 1908 PINE CLUB - C \$2,985 Oct-19 PINE ECHO - C \$2,985 Oct-19 PINE ECHO - C \$2,085 Oct-19 PINE SPLACE - C \$2,705 Oct-19 PINE SPLACE - C \$2,085 Oct-19 PINE SPLACE - C \$3,027 Oct-19 PINE SPLACE - C \$5,077 Oct-19 PINE SPL			Aug-19 8514 PINES PLACE - C Aug-19 20111 EIGHTEENTH FAIRWAY - I	\$4,298.80 \$1,941.12 \$3,996.45
Oct-19 20403 WOODSONG-1 51,072 CC-19 9020 TWFELTH FAIRWAY - C 54,164 CC-19 20700 ATASCOCITA SHORES - I 51,115 CC-19 20700 ATASCOCITA SHORES - I 51,115 CC-19 20700 ATASCOCITA SHORES - I 51,115 CC-19 20700 ATASCOCITA SHORES - I 52,705 CC-19 19 19 19 19 10 CLUSTER - C 53,705 CC-19 19 19 19 19 10 CLUSTER - C 52,705 CC-19 19 10 19 10 10 CLUSTER - C 52,705 CC-19 10 10 10 10 10 10 10 10 10 10 10 10 10			Aug-19 8300 FM 1960 - I Sep-19 8603 PINES PLACE - C	\$3,996.45 \$5,173.78 \$1,468.25
Oct-19 20700 ATASCOCITA SHORES - I Oct-19 SURINY SHORES - I Oct-19 12020 ATASCOCITA LARE - C Oct-19 12020 ATASCOCITA SHORES - C OCT-19 12020 AT			Oct-19 20403 WOODSONG - I Oct-19 8026 TWEFLTH FAIRWAY - C	\$1,072.41 \$4,164.82
Oct-19 19619 PINE CLUSTER - C \$2,895 Cot-19 PINES PLACE - C \$2,705 Oct-19 PINES PLACE - C \$2,705 Oct-19 PINES PLACE - C \$2,705 Nov-19 7011 PINES PLACE - C \$2,705 Doct-19 2009 PINES PLACE - C \$3,705 Doct-19 2009 PINES PLACE - C \$3,802 Doct-19 2009 PINES PLACE - C \$3,802 Doct-19 2009 PINES PLACE - C \$3,802 Jun-20 8042 ATSOCOITA POINT - C \$4,933 Jun-20 8042 ATSOCOITA POINT - C \$3,933 Jun-20 8042 ATSOCOITA POINT - C \$3,347 Jun-20 20415 WIODSONG - I \$2,375 Jun-20 7504 KINES RIVER - C \$3,347 Jun-20 7504 KINES RIVER - C \$3,477 Jun-20 8047 MAGNOLIA GLEN - I \$1,207 Feb-20 2009 AT ASSOCIAT SHORES - C \$3,374 Mac-20 8050 ATSOCIAT SHORES - C \$3,374 Mac-20 8050 PINES PLACE - C \$3,375 Mac-20 20410 PIENS PLACE -			Oct-19 20700 ATASCOCITA SHORES - I Oct-19 SUNNY SHORES - C	\$1,115.54 \$2,476.59
Oct-19 PINES PLACE - C No-19 7011 PM 1980 - C De-10 20286 NY POINT - C De-10 20284 SANDY SHORE - C Jan-20 2028 AT SCOCITA LAKE WAY - C Jan-20 2028 SAND SHORE - C Feb-20 2028 ATASCOCITA SHORES - C MA-20 3029 PINES PLACE - C MA-20 2028 ATASCOCITA SHORES - C MA-20 2028 ATASCOCITA SHORES - C JAND-20 2028 SAND SHORE - C JAND-20 2028 SAND SHORE - C JAND-20 2028 SAND SHORE - C MA-20 2028 ATASCOCITA SHORES - C JAND-20 2028 SAND SHORE - C MA-20 3028 SAND SHORE - C JAND-20 3			Oct-19 19619 PINE CLUSTER - C	\$1,947.71 \$3,702.60 \$2,893.00
De-19 20266 IV F POINT - C \$3,346 De-19 20123 SUNN Y SHORES - C \$4,086 De-19 20123 SUNN Y SHORES - C \$4,086 De-19 119514 SANDY SHORE - C \$3,086 De-19 119514 SANDY SHORE - C \$3,096 De-19 119514 SANDY SHORE - C \$3,097 De-19 2014 SHORES A TRECONTAL AND WAY - C \$3,497 Jan-20 20415 WOODSONG - I \$2,377 Jan-20 20415 WOODSONG - I \$2,377 Jan-20 2072 PINES BUNKER REND - C \$3,384 Jan-20 81727 PINES BUNKER REND - C \$5,077 Jan-20 7702 PINESHIRST SHADOW - C \$3,377 Jan-20 20514 PERRYOAK - I \$3,278 PE-20 2003 ATASOOCIT SHORES - C \$3,287 MM-20 2020 ATASOOCIT SHORES - C \$2,287 MM-20 2020 ATASOOCIT SHORES - C \$1,337 Apr-20 3015 PINESHIRST SHADOW - I \$1,337 Apr-20 1902 HUNSTWOOD - I \$1,337 Apr-20 1907 HUNSTWOOD -			Oct-19 PINES PLACE - C Nov-19 7011 FM 1960 - C	\$27,052.51 \$8,828.37
De-19 20914 ATASCOCITA POINT - C			Dec-19 20266 IVY POINT - C Dec-19 20123 SUNN Y SHORES - C	\$3,246.32 \$4,088.15
Jan-20 20415 WOODSONG -1			Dec-19 20914 ATASCOCITA POINT - C	\$3,340.57 \$4,932.70 \$3,494.87
Jan-20 8727 PIRES PLACE - C \$5,077 Jan-20 7702 RINGS RIVER - C \$3,377 Jan-20 7702 RINGS RIVER - C \$3,377 Jan-20 7702 RINGS RIVER - C \$3,271 Mar-20 8247 MAGNOLIA GLEN - I \$1,201 F64.20 20514 PERRYOAK - I \$1,202 F64.20 20515 SEVENTEENTH GREEN - C \$3,205 F64.20 2052 ATASCOCITA SHORES - C \$3,205 Mar-20 19007 PIRES PLACE - C \$3,205 Mar-20 8500 PINES PLACE - C \$3,205 Mar-20 8500 PINES PLACE - C \$3,205 Mar-20 20507 F0REST STREAM - I \$1,337 Apr-20 1962A TASSOCITA SHORES - C \$1,131 Apr-20 1962A TASSOCITA SHORES - C \$1,331 Apr-20 1962A TASSOCITA SHORES - C \$1,331 Apr-20 1962A THENSTWOOD - I \$1,207 Apr-20 8114 PINE GREEN - I \$3,506 Mar-20 8115 PINES PLACE - C \$3,205 Mar-20 8110 PINES PLACE - I \$3,606 Mar-20 19610 PINES PLACE - I \$3,606 Mar-20 19610 SWEET CLUM FOREST - C \$3,217 Mar-20 19610 FOREST - C \$3,217 Mar-20 19710 FOREST - C \$3,005 Mar-20 19710 FARSOCITA SHORES - C \$1,007 Mar-20 2060 SUNNY SHORES - C			Jan-20 20415 WOODSONG - I	\$3,494.87 \$2,375.39 \$3,834.88
Mm-20 8247 MAGNOLIA GLEN - i			Jan-20 8727 PINES PLACE - C Jan-20 7503 KINGS RIVER - C	\$5,074.19 \$3,475.19
Feb-20 8015 SEVENTEENTH GREEN - C			Mar-20 8247 MAGNOLIA GLEN - i	\$5,211.67 \$1,407.81
Mar-20 19907 PINEHURST TRAIL - I			Feb-20 8015 SEVENTEENTH GREEN - C Feb-20 19503 ATASCOCITA SHORES - I	\$1,228.68 \$8,899.16 \$3,740.17
Feb-20 20226 ATASCOCITS SHORES - C Apr-20 20250 FOREST STREEMA - I Apr-20 19623 HURSTWOOD - I Apr-20 19624 HURSTWOOD - I Apr-20 2010 SWEETGIM FOREST - C Apr-20 2010 SWEETGIM FOREST - I Apr-20 2010 SWEETGIM FOREST - I Apr-20 2010 THE STREEM - I Apr-20 2010 FOREST - I Apr-20 2010 FIRESTWOOD - I APP-20 2010 FIRESTWOOD -			Mar-20 19907 PINEHURST TRAIL - I Mar-20 20220 ATASCOCITA SHORES - C	\$4,387.88 \$2,887.00
Apr-20 19623 HURSTWOOD - 1 \$1,200 Apr-20 1971 PINE GREEN - 2 \$3,368 Apr-20 1971 PINE GREEN - 2 \$3,368 Apr-20 1971 TAMARRON COURT - C \$8,276 May-20 1981 TAMARRON COURT - C \$3,371 May-20 1971 DEWERTON FOREST - C \$3,371 May-20 20410 PERRYONK - 1 \$1,577 May-20 1971 DEWERTONK - 1 \$1,577 May-20 1971 DEWERTONK - 1 \$1,577 May-20 1971 DEWERTONK - 1 \$1,577 May-20 1971 PINE SHORES - C \$1,770 May-20 1971 DEWERTONK - C \$3,000 Julian 20 2020 1771 O SWEET FOREST - 1 \$3,200 Aug-20 1971 O SWEET FOREST - 1 \$3,200 Aug-20 1971 O SWEET FOREST - 1 \$3,200			Feb-20 20226 ATASCOCITS SHORES - C	\$3,289.96 \$1,131.41
MMy-20 7811 TAMARRON COURT - C			Apr-20 19623 HURSTWOOD - I	\$1,533.44 \$1,207.69 \$3,466.05
Mmy-20 20410 PERRYOAK - 1 \$1,577			Apr-20 8502 PINES PLACE - I May-20 7811 TAMARRON COURT - C May-20 18510 SWEETCI M FOREST - C	\$1,961.91 \$8,874.93 \$3,317.36
May-18 NOBLE RUN S151 May-20 8007 PME SV STES C S151 May-20 8007 PME SV STES C S151 May-20 7821 FM 1980 6 - C S1,00 Jul-20 2026 A TAS/COCTA LAKE - C S3,05 Aug-20 19710 SWEET FOREST - I S3,156 Jul-20 2040 DAVIN MST - I S1,100			May-20 20410 PERRYOAK - I	\$3,317.36 \$1,679.26 \$2,152.24 \$3,768.72
Jun-20 /82! FM 1980 c - C \$1,200 Jul-20 2026 A TASCOCITA LAKE - C \$3,05 Aug-20 1970 0 WEFF FOREST - 1 \$3,15 Jul-20 2046 DANN MIST - 1 \$1,500			May-20 20119 ATASCOCITA SHORES - I May-18 1 NOBLE RUN - I May-20 8407 PINE SHORES - C	\$513.87 \$1,706.43
Jul-20 20406 DAWN MIST - I \$1,600			May-20 20080 SUNNY SHORES - C Jun-20 7821 FM 1960 E - C	\$3,083.68 \$1,207.69
			Jul-20 20246 A IASCOLLIA LAKE - C Aug-20 19710 SWEET FOREST - I Jul-20 20406 DAWN MIST - I	\$3,052.98 \$3,219.16 \$1,600.83
TOTAL \$384,808.40 GRAND TOTAL \$1,454,598	TOTAL	\$384,808.40		\$1,454,599.84

HARRIS COUNTY MUNICIPAL UTILITY DISTRICT NO. 132 HISTORICAL MAJOR MAINTENANCE SUMMARY Expenses \$2000 and Over Jul-20

	WATER PLANT #1	
REPAIR		
DATE	DESCRIPTION	COST
Jun-15 REPLA	CED MERCOID SWITCH	\$975.87
Jul-15 REPLA	CED AIR LINE	\$600.49
Jun-15 INSTAL	LED WELL LOANER MOTOR	\$1,320.23
Nov-15 REPAIR	RED WELL 1	\$53,468.64
Jun-16 REPLA	CED 12" CHECK VALVE	\$3,424.14
Sep-16 CLEAN	GST 1	\$15,892.56
Sep-16 REPAIR	RED ATS	\$4,949.32
Aug-17 CLEAN	ED THE GST	\$4,770.49
Sep-17 CLEAN	ED GST AND HPT	\$6,234.49
Aug-17 REPLA	CED BP CONTACTS & WP2	\$6,923.54
Sep-17 REPLA	CED WELL MOTOR	\$42,445.70
	ED GST 1, HPT 1 AND 3	\$3,054.39
Jun-18 CLEAN	ED GST 2	\$5,101.70
Aug-18 REPLA	CED AIR COMPRESSOR BELT	\$2,257.20
Dec-18 REPLA	CED SOFT START	\$10,621.02
Jan-19 REPAIR	RED WELL MOTOR	\$29,801.20
Jan-19 REPAIR	RED WELL MOTOR	\$29,801.20
Jun-19 REPLA	CED BLEACH PUMP	\$2,400.00
Jul-19 INSTAL	LED BACKUP BLEACH PUMP	\$2,400.00
Aug-19 REPLA	CED SOIL FROM BLEACH LEAK	\$2,453.95
Oct-19 CALIBR	RATE PLC	\$2,878.74
May-20 REPAIR	R BP 4	\$17,385.50
May-20 REPAIR	R GENERATOR EXHAUST	\$3,755.30
TOTAL	_	\$252,915.67

	WATER PLANT #2				
REPAIR					
DATE	DESCRIPTION	COST			
lun-15	REPLACED BOOSTER PUMP 2 BREAKER	\$5.977.91			
	REPLACED WELL MOTOR	\$32,302.60			
	REPAIRED WELL METER	\$4.364.80			
	REPAIRED BOOSTER PUMP MOTOR 1	\$4,199.53			
	REPLACED GENERATOR TRANSFER SWITCH	. ,			
	REPAIRED BP MOTOR 3	\$5,696.21			
Feb-17	REINSTALLED BP MOTOR 1	\$3,631.57			
Sep-17	VACTORED AND CLEANED GST	\$3,995.07			
	PUCHASED CONTROL TRANSFORMER	\$4,790.72			
May-18	REPLACED BOOSTER PUMP 3 STARTER	\$4,232.10			
Sep-18	REPLACED BP MOTOR 1	\$5,992.59			
	REPAIR BP2	\$5,041.69			
Nov-18	REPLACED 12" GATE VALVE	\$3,749.19			
Feb-19	PURCHASED AIR RELEASE VALVE	\$2,490.40			
Mar-19	GLEANED GST 2	\$4,950.00			
Jun-19	REPLACED BLEACH PUMP	\$2,400.00			
Jul-19	INSTALLED BACKUP BLEACH PUMP	\$2,400.00			
Feb-20	REPAIR AIR RELEASE VALVE	\$3,462.13			
Mar-20	INSTALL SURGE PROTECTION	\$2,964.07			
Mar-20	REPLACED GST LEVEL GAUGE	\$3,365.61			
	TOTAL	\$117,739.78			

LIFT STATION #1				
REPAIR				
DATE	DESCRIPTION	COST		
Apr-16 DERAGO	GED LIFT PUMPS	\$2,080.85		
	D LIFT STATION	\$28,429.56		
	ASE LIFT PUMPS	\$85,987.55		
	ED BREAKERS AND OVERLOADS	\$6,292.44		
	D LIFT STATION AFTER HURRICANE	\$9,682.83		
Sep-17 REPLAC		\$2,133.56		
Oct-18 CLEANE		\$5,459.65		
Oct-18 INSTALL	ED CONTROL PANEL EXHAUST FAN	\$2,303.94		
Nov-18 REPAIR	ED RAILS	\$2,661.12		
Nov-18 INSTALL	ED SOFT START	\$2,792.44		
Jan-19 REPAIR	ED LIFT PUMP 2	\$17,500.57		
Apr-19 REPAIR	ED LP 1	\$18,168.47		
May-19 CLEANE	D GREASE FROM LIFT STATION	\$25,808.13		
Aug-19 REMOVI	E RAGS FROM LP3	\$1,278.65		
Aug-19 CLEANE	D GREASE FROM LIFT STATION	\$13,191.49		
Aug-19 REPLAC	ED LP3 CONTACTS	\$1,722.82		
Dec-19 REPAIR	ED LP2 CHECK VALVE	\$2,761.35		
	NAL LS CLEANING	\$6,068.09		
	ASED/INSTALLED MIXERS	\$22,241.95		
TOTAL		\$234,323.51		

REPAIR	LIFT STATION #2	
DATE	DESCRIPTION	COST
Apr-18 REPL	ACED ATS	\$5,081.63
Jun-18 REPL	Jun-18 REPLACED LP3	
Jun-18 CLEA	Jun-18 CLEANED LIFT STATION	
Sep-18 REPLACED GENERATOR		\$37,950.00
May-19 CLEA	\$2,020.88	
TOTA	L	\$57,441.89

LIFT STATION #3				
REPAIR				
DATE	DESCRIPTION	COST		
Nov-15 REPA	IRED LP1	\$5,357.65		
Apr-18 REPL	ACED ATS	\$5,081.63		
Sep-18 REPL	ACED GENERATOR	\$37,950.00		
Jan-19 REPL	ACED FLOODED EQUIPMENT	\$8,500.00		
I	_			
TOTA	L	\$56,889.28		

WATER LINE REPAIRS				
REPAIR DATE ADDRESS	COST			
Jan-15 8627 PINES PLACE - C Jun-15 21222 ATASCOCITA PLACE - I	\$4,328.75 \$2,135.64			
Jun-15 PINE ECHO; PINE SHORES - C	\$2,135.84 \$4,643.85			
Jun-15 KINGS RIVER;ATASCOCITA SHOP				
Jun-15 7803 LAKE MIST - C Jun-15 20422 PERRYOAK - C	\$57,350.34 \$3,480.62			
Jun-15 8203 MAGNOLIA GLEN - I Jun-15 20315 ARROW COVE - C	\$2,861.71 \$3,915.68			
Jun-15 PINE ECHO; PINE SHORES - I	\$3,967.68			
Jul-15 20339 ATASCOCITA SHORES - C Jul-15 CLEANED AND OPERATED VALV	\$6,434.08			
Mar-15 8406 ATASCOCITA LAKE WAY - C	ES \$10,293.06 \$2,491.30			
Sep-15 7903 DEATON - C Oct-15 7710 HURST FOREST - C	\$2,727.43 \$4,325.73			
Oct-15 20510 SUNNY SHORES - C	\$3,199.05			
Oct-15 20206 ATASCOCITA LAKE Oct-15 8334 BUNKER BEND - C	\$1,366.75 \$7,911.10			
Oct-15 20543 ATASCOCITA SHORES - C	\$3,394.63			
Oct-15 8723 PINES PLACE - C Oct-15 20506 ATASCOCITA SHORES - C	\$3,747.85 \$3,661.83			
Sep-15 20310 SPOONWOOD - C	\$11,368.97			
Oct-15 8331 LAUREL LEAF - C Oct-15 6300 FM 1960 EAST	\$3,068.52 \$5,442.06			
Oct-15 20319 ATASCOCITA SHORES	\$9,045.70			
Oct-15 8022 TWELFTH FAIRWAY - C Nov-15 20407 SUNNY SHORES - C	\$12,269.95 \$2,556.33			
Oct-15 19523 AUTUMN CREEK - C	\$5,227.53			
Oct-15 19607 AUTUMN CREEK - C Nov-15 20006 LEGEND OAK - C	\$2,661.06 \$4,049.35			
Nov-15 20339 ALLEGRO SHORES - C	\$4,935.76			
Nov-15 20014 EIGHTEENTH FAIRWAY - I Dec-15 20115 ATASCOCITA SHORES - I	\$6,256.40 \$4,903.00			
Jan-16 8007 SEVENTEENTH GREEN - I	\$2,083.81			
Nov-15 8602 PINE SHORES - I Feb-16 20510 RIVERSIDE PINES - C	\$2,102.09 \$6,046.17			
Feb-16 8003 HURST FOREST - C	\$4,834.19			
Nov-15 20010 EIGHTEENTH FAIRWAY - I Jan-16 19511 SWEETGUM FOREST - C	\$3,280.48 \$2,225.98			
Jan-16 8014 PINE CUP - I	\$2,097.78			
Dec-15 8300 FM 1960 EAST - C Jan-16 8007 SEVENTEENTH GREEN - C	\$2,444.82 \$2,936.31			
Mar-16 19619 GAMBLE OAK - C Mar-16 20315A SUNNY SHORES - C	\$3,442.58 \$3,048.30			
May-16 ATASCA OAKS FV - C	\$3,048.30 \$2,986.82			
May-16 20323 ATASCOCITA SHORES - C Mar-16 20003 PINEHURST PLACE - C	\$3,146.90 \$8,421.19			
Jun-16 8202 ARROW COVE - C	\$5,925.15			
Jul-16 7807 CHERRY PLACE CT - I May-16 7815 LAKE MIST COURT - I	\$2,037.52 \$6,193.83			
Jul-16 8015 SEVENTEENTH GREEN - C	\$2,039.37			
Jul-16 19623 AUTUMN CREEK - C Jul-16 19507 AUTUMN CREEK - C	\$7,138.91 \$2,703.02			
Oct-16 20347 ACAPULCO COVE - C	\$3,782.50			
Sep-16 8523 PINES PLACE - C Oct-16 20103 MAGNOLIA BEND - C	\$3,078.73 \$3,567.03			
Oct-16 6725 ATASCOCITA ROAD - C	\$3,655.78			
Nov-16 8010 TWELFTH FAIRWAY - C Nov-16 8111 PINE GREEN - C	\$3,400.30 \$2,094.02			
Nov-16 19918 SWEETGUM FOREST - C Nov-16 6626 FM 1960 EAST - C	\$2,748.21 \$3,545.75			
Dec-16 7910 SEVENTEENTH GREEN - C	\$3,515.75 \$4,720.61			
Dec-16 20331 ACAPULCO COVE - C Dec-16 20342 ALLEGRO SHORES - C	\$4,653.77 \$4,723.76			
Dec-16 7501 FM 1960 EAST - C	\$23,597.73			
Feb-17 20006 LUCIA - I Mar-17 8319 LAUREL LEAF - C	\$2,046.02 \$4,390.59			
Jan-17 20266 IVY POINT - C	\$2,705.39			
Mar-17 20010 FAWN HOLLOW - C Mar-17 8739 PINES PLACE - C	\$2,341.45 \$6,007.08			
Apr-17 19510 SUNCOVE -C	\$2,603.08			
May-17 20335 ACAPULCO COVE - I May-17 8323 LAUREL LEAF - C	\$2,286.13 \$3,258.79			
May-17 7815 Magnolia Cove Ct	\$2,803.37			
Jun-17 8735 PINES PLACE DR - C Jun-17 20411 Spoonwood Dr	\$3,545.23 \$2,153.64			
Jul-17 REPAIRED 7 COMMERCIAL METE	RS \$2,794.00			
May-17 MATERIALS FOR 16 VALVES Jul-17 INSTALLED INTERCONNECT VAL	\$17,811.55 VE \$11,438.22			
Jul-17 19611 PINE ECHO DR	\$3,661.53			
May-17 INSTALLED 16-INCH VALVE 7351 May-17 INSTALLED 16-INCH INSTA-VALVI				
Jun-17 INSTALLED 2' IRR SHORT TAP AN	D METER \$3,000.00			
Sep-17 8323 REBAWOOD - C Sep-17 8026 SEVENTEENTH GREEN - I	\$10,216.71 \$2,266.92			
Sep-17 7807 CHERRY PLACE CT - C	\$9,872.10			
May-17 8619 PINES PLACE - C Oct-17 19611 PINE ECHO - C	\$2,353.85 \$7,316.28			
Jul-17 8300 FM 1960 METER	\$9,362.10			
Oct-17 8610 TIMBER VIEW - C Oct-17 8410 BUNKER BEND - C	\$2,079.00 \$2,578.62			
Oct-17 8030 TWELFTH FAIRWAY - C Nov-17 20430 PERRYOAK-C	\$3,143.95			
Dec-17 8423 REBAWOOD - C	\$8,210.09 \$4,573.32			
Oct-17 8723 PINES PLACE - C Dec-17 20419 ATASCOCITA SHORES	\$2,539.85 \$2,359.29			
TOTAL	\$2,339.29 \$530,799.31			

Jan-18 8010 REBAWOOD - C	\$3,666.96
Jan-18 20015 LEGEND OAKS - C	\$1,313.40
Feb-18 8118 PINE GREEN - C	\$3,106.23
Feb-18 8603 SUMMIT PINES - C	\$2,019.63
Jan-18 8726 TIMBER VIEW - C	\$2,375.25
Mar-18 8338 ATASCOCITA LAKE WAY - C	\$4,431.94
Apr-18 8214 SHOREGROVE - C	\$8,804.99
Apr-18 8019 REBAWOOD - C	\$2,935.94
Apr-18 20419 SPOONWOOD - C	\$3,145.69
Apr-18 7814 TWELFTH FAIRWAY - C	\$4,227.35
May-18 8014 PINE CUP - C	\$3,541.21
May-18 19520 PINEHURST TRAIL - C	\$6,334.31
May-18 ATASCA OAKS;FM 1960-C	\$3,150.28
Mar-18 8731 PINES PLACE - C	\$3,431.57
Jun-18 20007 PINEHURST BEND - I	\$2,164.48
Jun-18 8710 FM 1960	\$4,686.21
Apr-18 20503 ATASCOCITA SHORES - C	\$6,436.23
Aug-18 20019 SWEETGUM FOREST - I	\$3,458.34
Jul-18 8739 PINES PLACE - C	\$7,779.47
Aug-18 20228 SUNNY SHORES - C	\$4,672.74
Aug-18 7806 PINE GREEN - C	\$2,125.90
Aug-18 ATASCOCITA SHORES	\$12,704.48
Aug-18 8306 BUNKER BEND - C	\$2,266.60
Aug-18 20015 LEGEN OAKS - C	\$2,579.92
Sep-18 8222 AMBER COVE - C	\$4,297.22
Sep-18 20327 ACAPULCO COVE - C	\$4,867.77
Sep-18 8203 AMBER COVE - C	\$3,181.84
Oct-18 8519 REBAWOOD - C Oct-18 20330 ATASCOCITA SHORES - I	\$4,589.81 \$5,140.74
	\$5,149.74 \$5,654.12
Oct-18 20320 ATSCOCITA SHORES - C Jan-19 8954 SHIREVIEW - C	\$5,654.12 \$3,433.36
Jan-19 20526 PERRYOAK - C	\$3,133.26 \$4,308.30
Jan-19 20014 EITHGEENTH FAIRWAY - C	\$4,679.65
Dec-18 18918 TOWN CENTER - C	\$8,337.57
Mar-19 19511 SHOREVIEW - I	\$2,347.55
Mar-19 7806 BEAVER LAKE - C	\$3,399.42
Jan-19 20515 RIVERSIDE PINES - C	\$2,197.77
Mar-19 8510 PINES PLACE - C	\$2,932.66
Apr-19 8343 ATASCOCITA LAKE WAY - I	\$5,779.41
Apr-19 KINGS PARKWAY;FM 1960	\$4,448.37
May-19 8303 ACAPULCO COVE - I	\$2,789.52
May-19 8346 ATASCOCITA LAKE WAY - C	\$4,363.14
May-19 DISTRICT AREA - METER TESTING	
Jun-19 7711 PINE CUP -C	\$3,314.00
Jun-19 8019 SEVENTEENTH GREEN - C	\$8,023.69
Jun-19 20007 EIGHTEENTH FAIRWAY - I	\$2,741.94
Jun-19 8307 LAUREL LEAF - I	\$2,899.79
Jul-19 7525 FM 1960 - I	\$2,832.29
Jul-19 8419 PINE SHORES - C	\$5,084.61
Jul-19 KINGS PARKWAY FV - C	\$2,641.50
Aug-19 8742 TIMBER VIEW - C	\$10,641.36
Sep-19 8603 PINES PLACE - C	\$5,173.78
Aug-19 8514 PINES PLACE - C	\$4,298.80
Oct-19 8026 TWEFLTH FAIRWAY - C	\$4,164.82
Oct-19 SUNNY SHORES - C	\$2,476.59
Oct-19 PINE ECHO - C	\$2,893.00
Oct-19 PINES PLACE - C	\$27,052.51
Nov-19 7011 FM 1960 - C	\$8,828.37
Dec-19 19514 SANDY SHORE - C	\$3,340.57
Dec-19 20914 ATASCOCITA POINT - C	\$4,932.70
Dec-19 20123 SUNN Y SHORES - C	\$4,088.15 \$2,404.97
Jan-20 8423 ATSCOCITA LAKE WAY - C Jan-20 20415 WOODSONG - I	\$3,494.87 \$2,375.39
Jan-20 8727 PINES PLACE - I	\$4,031.01
Jan-20 7503 KINGS RIVER - C	: '
Jan-20 7702 PINEHURST SHADOW - C	\$3,475.19 \$5,211.67
Feb-20 8015 SEVENTEENTH GREEN - C	\$5,211.67 \$8,899.16
Feb-20 19503 ATASCOCITA SHORES - I	\$3,740.17
Jan-20 8318 BUNKER BEND - C	\$3,834.88
Dec-19 20266 IVY POINT - C	\$3,246.32
Jan-20 8727 PINES PLACE - C	\$5,074.19
Mar-20 20220 ATASCOCITA SHORES - C	\$2,887.00
Mar-20 8503 PINES PLACE - c	\$3,289.96
Apr-20 8114 PINE GREEN - c	\$3,466.05
May-20 7811 TAMARRON COURT - C	\$8,874.93
May-20 19510 SWEETGUM FOREST - C	\$3,317.36
May-20 8707 PINES PLACE - I	\$2,152.24
May-20 20119 ATASCOCITA SHORES - I	\$3,768.72
May-20 20080 SUNNY SHORES - C	\$3,083.68
Júl-20 20246 ATASCOCITA LAKE - C	\$3,052.98
Aug-20 19710 SWEET FOREST - I	\$3,219.16
TOTAL	\$900,377.81

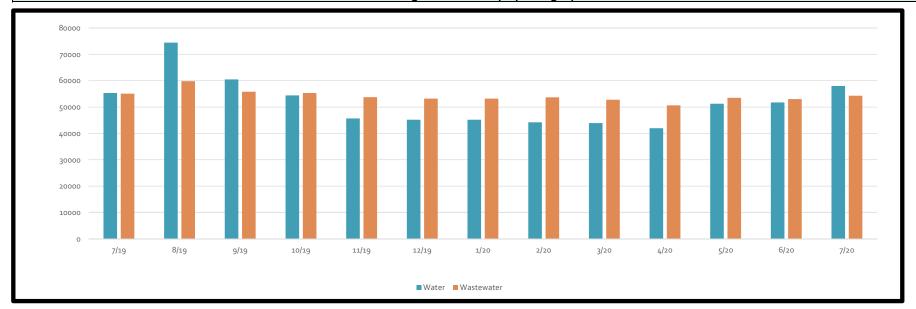
	SEWER LINE REPAIRS					
REPAIR						
DATE	ADDRESS	COST				
Apr-15 19703	FAIRWAY ISLAND - C	\$2,860.0				
Jun-15 20019	SWEETGUM FOREST - C	\$4,083.2				
Jun-15 7803 L	AKE MIST - C	\$3,085.0				
Oct-15 GOLF	COURSE STORM LINE	\$9,459.6				
Nov-15 20314	ALLEGRO SHORES - C	\$5,720.3				
Nov-15 20511	PERRYOAK - C	\$3,025.0				
Oct-15 8307 R	EBAWOOD - C	\$8,307.7				
Nov-15 8218 A	MBER COVE - I	\$2,731.4				
Dec-15 20014	EIGHTEENTH FAIRWAY - C	\$37,580.5				
Nov-15 20014	EIGHTEENTH FAIRWAY - C	\$3,200.8				
Jun-16 LIFT S	TATION 1	\$2,453.9				
Jun-16 PURCI	HASED 18" CHECK VALVE	\$14,522.3				
Jun-16 8307 R	EBAWOOD - I	\$3,090.5				
Jul-16 7907 P	INE GREEN - I	\$2,223.1				
Jul-16 GIS Su	rvey	\$5,780.0				
Aug-16 GIS Su		\$7,760.0				
Sep-16 GIS Su		\$2,760.0				
Jan-17 8314 B	UNKER BEND - C	\$3,502.4				
Jan-17 20303	SPOONWOOD - C	\$2,626.8				
Feb-17 19706	FAIRWAY ISLAND - C	\$4,876.6				
Mar-17 20303	SPOONWOOD - I	\$2,531.2				
	UNKER BEND - C	\$2,750.0				
Feb-17 20102	ATASCOCITA SHORES - C	\$2,750.0				
May-17 20303	SPOONWOOD - C	\$2,026.2				
Aug-17 21219	KINGS RIVER POINT	\$6,100.0				
Aug-17 21219	KINGS RIVER POINT	\$4,535.5				
Dec-17 8318 B	UNKER BEND	\$38,222.1				
May-18 8731 P	INES PLACE	\$9,578.1				
Aug-18 8743 P	INES PLACE	\$5,679.0				
Jan-19 SUNN	Y SHORES	\$7,579.1				
May-19 21219	KINGS RIVER POINT	\$8,863.2				
Jun-19 SUNN	Y SHORES;COUNTRY CLUB	\$59,876.3				
Jun-19 COUN	TRY CLUB	\$6,291.9				
Aug-18 TWELF	TH FAIRWAY;FAIRWAY ISLAND	\$4,988.5				
	ICT AREA - TV STORM LINES	\$3,834.3				
Oct-19 8743 P	INES PLACE - SEWER MAIN	\$68,934.4				
Nov-19 7927 F	M 1960 EAST - C	\$4,380.7				
TOTAL		\$368,570.6				



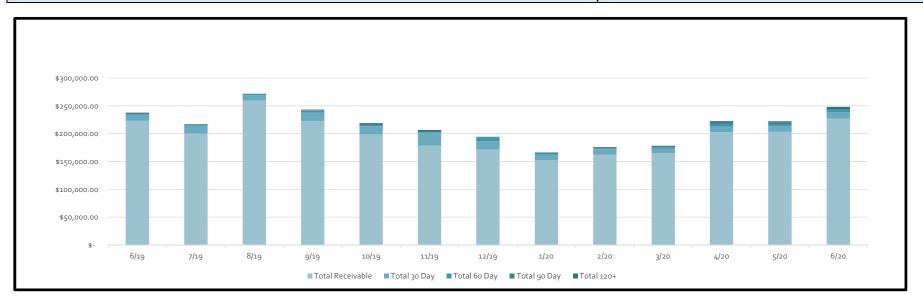
Billing Summary

Description	Jul-19	Jul-20
Number of Accounts Billed	1929	1923
Avg Water Use for Accounts Billed in gallor	15,902	17,974
Total Billed	\$ 199 , 372	\$ 222,141
Total Aged Receivables	\$ 642	\$ 4,934
Total Receivables	\$ 200,014	\$ 227,074

12 Billing Month History by Category



12 Month Accounts Receivable and Collections Report



Date	Total Receivable	Total 30 Day	Total 6o Day	Total 90 Day	Total 120+
6/19	\$ 222,948.34	\$ 10,771.93	\$ 1,648.30	\$ 540.87	\$ 1,690.71
7/19	\$ 200,013.59	\$ 14,557.97	\$ 2,149.42	\$ 337.46	\$ 254.42
8/19	\$ 259,231.98	\$ 9,810.13	\$ 1,129.24	\$ 1,145.46	\$ 442.83
9/19	\$ 222,838.20	\$ 14,955.34	\$ 3,500.25	\$ 756.35	\$ 1,163.10
10/19	\$ 198,546.91	\$ 14,665.85	\$ 1,671.79	\$ 3,210.93	\$ 1,005.36
11/19	\$ 178,934.13	\$ 22,082.96	\$ 1,724.05	\$ 487.88	\$ 3,357.68
12/19	\$ 171,123.87			\$ 687.66	\$ 591.84
1/20	\$ 152,083.04	\$ 10,418.05	\$ 1,211.42	\$ 1,504.27	\$ 821.87
2/20	\$ 162,413.62	\$ 9,932.71	\$ 1,627.97	\$ 578.50	\$ 1,537.97
3/20	\$ 164,854.93	\$ 7,819.59	\$ 3,106.30	\$ 1,010.12	\$ 1,589.80
4/20	\$ 202,578.21	\$ 10,531.23	\$ 4,361.57	\$ 1,990.55	\$ 2,929.71
5/20	\$ 203,121.81	\$ 10,299.91	\$ 3,945.39	\$ 2,185.43	\$ 2,618.70
6/20	\$ 227,074.38	\$ 11,241.04	\$ 3,409.20	\$ 2,165.18	\$ 4,141.46

8/13/2020

8/13/2020

7/6/2020 7/21/2020

Board Consideration to Write Off	\$4.80
Board Consideration Collections	\$35.80
Delinquent Letters Mailed	105
Delinquent Tags Hung	39
Disconnects for Non Payment	



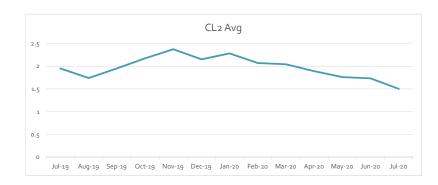
Water Production and Quality

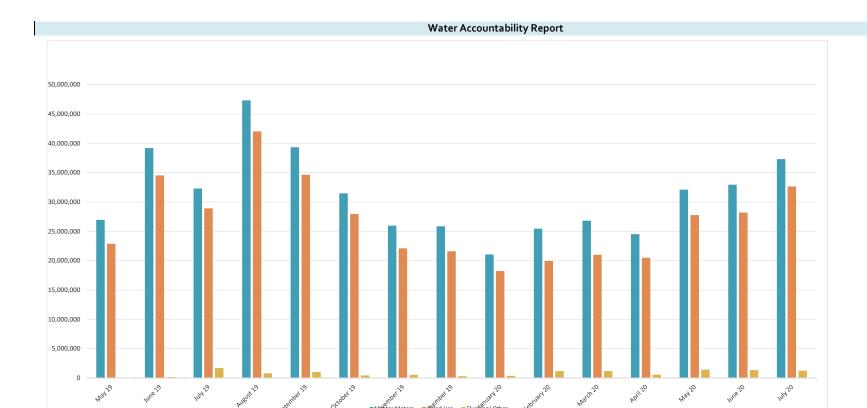
Water Quality Report - Disinfection Monitoring

Current Annual Avg

1.97

Date	CL ₂ Avg
Jul-19	1.95
Aug-19	1.74
Sep-19	1.95
Oct-19	2.17
Nov-19	2.37
Dec-19	2.15
Jan-20	2.28
Feb-20	2.07
Mar-20	2.04
Apr-20	1.89
May-20	1.76
Jun-20	1.73
Jul-20	1.5





Water Accountability Report Historical

Month	Read Date	Number of Connections	Master Meters	Billed Use	Flushing/ Other	Gal.s Loss (-)	Accounted For %	Annual Running Avg
May-19	5/22/19	1936	26,954,000	22,903,000	82,100	4,133,100	85%	
Jun-19	6/25/19	1938	39,211,000	34,545,000	171,937	4,837,937	89%	
Jul-19	7/23/19	1937	32,292,000	28,909,000	1,701,500	5,084,500	95%	
Aug-19	8/27/19	1937	47,326,000	42,041,000	806,000	6,091,000	91%	
Sep-19	9/26/19	1937	39,323,000	34,644,000	1,018,240	5,697,240	91%	
Oct-19	10/25/19	1939	31,467,000	27,965,000	439,897	3,941,897	90%	
Nov-19	11/25/19	1940	25,973,000	22,086,000	536,280	4,423,280	87%	
Dec-19	12/26/19	1941	25,874,000	21,610,000	302,800	4,566,800	85%	
Jan-20	1/24/20	1941	21,056,000	18,231,000	365,600	3,190,600	88%	
Feb-20	2/25/20	1941	25,457,000	19,938,000	1,192,800	6,711,800	83%	
Mar-20	3/26/20	1942	26,814,000	21,018,000	1,182,250	6,978,250	83%	
Apr-20	4/24/20	1942	24,527,000	20,481,000	574,600	4,620,600	86%	
May-20	5/27/20	1943	32,118,000	27,778,000	1,424,145	5,764,145	91%	
Jun-20	6/25/20	1944	32,954,000	28,214,000	1,342,000	6,082,000	90%	
Jul-20	7/24/20	1944	37,312,000	32,659,000	1,258,500	5,911,500	91%	

*90000 drain gst

*Mics Leaks caused by contractors

*Interconnect open with HC151 by contractor

*FV leak on FM 1960

HC 132 Pymts for 5/1/19 - 5/31/19

				,	HC 132 Pymts to	or 5/1/19 - 5/31/19				
Mail	Web - CC	CC ACH	Instapay 11	IVR - CC	Web-Eck	Web - Eck 83	Bank ACH 378	IVR - Eck	Uscan 472	Jreceivable Wa
							Total Pa	yments	1746	
						or 6/1/19 - 6/30/19				
Mail	Web - CC 178	120	CC Instapay	IVR - CC 38	Web-Eck 88	Instapay-Eck 2	Bank ACH 388	IVR - Eck 50	Uscan 480	Jreceivable Wa 393
					HC 132 Pymts fo	or 7/1/19 - 7/31/19	Total Pa	yments	1767	
Web - CC	CC ACH	CC Instapay	IVR - CC	Web - Eck	Instapay - Eck	Bank ACH	IVR - Eck	Uscan	Jreceivable	Walkins
177	120	18	39	86	1	380	55	494	417	8
						or 8/1/19 - 8/31/19	Total Pa		1795	
Web - CC 193	CC ACH	CC Instapay	IVR - CC 50	Web - Eck 82	Instapay - Eck 3	Bank ACH 383	IVR - Eck	Uscan 500	Jreceivable 406	Walkins 8
					Casa Bumto for	10/1/19 - 10/31/19	Total Pa	yments	1808	
Web - CC	CC ACH	CC Instapay	IVR - CC		Instapay - Eck		IVR - Eck	Uscan	Ireceivable	Walkins
202	121	16	55	96	6	385	62 62	485	378	6
				н	C 132 Pvmts for	r 11/1/19 - 11/30/19	Total Pa	yments	1812	
Web - CC	CCACH	CC Instapay	IVR - CC		Instapay - Eck		IVR - Eck	Uscan	Ireceivable	Walkins
200	121	19	38	82	1	387	56	459	385	5
				н	C 132 Pymts for	12/1/19 - 12/31/19	Total Pa	yments	1753	
Web - CC	CC ACH	CC Instapay	IVR - CC	Web - Eck	Instapay - Eck	Bank ACH	IVR - Eck	Uscan co8	Jreceivable	Walkins
					HC 132 Pymts fo	or 1/1/20 - 1/31/20	Total Pa	yments	1839	
Web - CC	CC ACH	CC Instapay			Instapay - Eck		IVR - Eck		Jreceivable	Walkins
228	119	20	58	97 F	HC 132 Pymts fo	387 or 2/1/20 - 2/28/20	57 Total Pa	456 yments	409 1844	7
Web - CC	CC ACH	CC Instapay	IVR - CC	Web - Eck	Instapay - Eck		IVR - Eck	Uscan	Jreceivable	Walkins
185	131	17	46	89	2	398	57	470	365	8
				ŀ	HC 132 Pymts fo	or 3/1/20 - 3/31/20	Total Pa	yments	1768	
Web - CC 198	CC ACH	CC Instapay	IVR - CC	Web - Eck	Instapay - Eck	Bank ACH	IVR - Eck	Uscan	Jreceivable	Walkins
190	120	10	52	104	3	401	Total Pa	yments	1791	9
					- /	or 4/1/20 - 4/30/20				
Web - CC 194	CC ACH	CC Instapay	IVR - CC	Web - Eck 92	Instapay - Eck	Bank ACH 405	IVR - Eck	Uscan 434	Jreceivable 401	Walk ins
					HC 132 Pymts fo	or 5/1/20 - 5/31/20	Total Pa	yments	1759	
Web - CC	CC ACH	CC Instapay	IVR - CC		Instapay - Eck		IVR - Eck		Jreceivable	
201	127	13	35	89 F	2 HC 132 Pymts fo	409 or 6/1/20 - 6/30/20	Total Pa	414 yments	410 1763	13
Web - CC	CC ACH	CC Instapay	IVR - CC	Web - Eck	Instapay - Eck	Bank ACH	IVR - Eck	Uscan	Jreceivable	Walkins
191	130	16	44	89	6	417	42	447	416	7
					HC 132 Pymts fo	or 7/1/20 - 7/31/20	Total Pa		1805	
									Ireceivable	Marallalan
Web - CC 195	CC ACH	CC Instapay	IVR - CC	Web - Eck 82	Instapay - Eck	Bank ACH	IVR - Eck 48	Uscan 424	423	4
195 /eb - CC =	129 Customer	21 made a cred		82 ent online	3	Bank ACH 414		424		4

Reporting on date: 7/1/2020 through 7/31/2020

Inframark

District: Agents: HORIZON REGIONAL MUD #1, HORIZON REGIONAL MUD #2, HORIZON REGIONAL MUD #3, HORIZON REGIONAL MUD #4, HARRIS COUNTY MUD #5, HARRIS COUNTY UD #6, HARRIS ...

Problem Codes: Problem Codes: Adjustment Requests, Billing Inquiries, COVID19, Delinquency, Escalation, General Account Inquires, IVR/AVR Payment Inquiries, Misapplied Payment, Mis ...

Harris County Mud 132

	Number of	Percent of	Q1	Q2	Average	Average	
Call Reason Code	Calls	Total Calls	Score	Score	Talk Time	Wrap Time	FCR %
110 - Adjustment Requests	2	6.25%	80	100			100.00%
120 - Billing Inquiries	15	46.88%					100.00%
140 - Escalation	2	6.25%	60	80			100.00%
150 - General Account Inquires	6	18.75%	100	100			100.00%
190 - MVI	3	9.38%					66.67%
210 - MVO	2	6.25%					100.00%
250 - Service Outages/Leaks	1	3.13%					100.00%
260 - Water Quality Concern	1	3.13%	100	100			100.00%

Sample	PWSID	PWS Name	Sample Site	County	Collection	Collection	Collector	Analysis	System	Sample	Source	Chlorine	Total	E. coli
ID	PWSID	PWS Name	Sample Site	County	Date	Time	Collector	Time	Type	Туре	Source	mg/L	Coliform	E. COII
7200518	1010616	HC MUD 132	7722 Twelth Fairway	Harris	07/06/20	11:36	RD	18:05	Public	Distribution	Well	1.20	not found	not found
7200519	1010616	HC MUD 132	20327 Sunny Shore	Harris	07/06/20	11:43	RD	18:05	Public	Distribution	Well	1.67	not found	not found
7200520	1010616	HC MUD 132	20335 Atascocita Shores	Harris	07/06/20	11:50	RD	18:05	Public	Distribution	Well	1.61	not found	not found
7200521	1010616	HC MUD 132	8338 Bunker Bend	Harris	07/06/20	11:57	RD	18:05	Public	Distribution	Well	1.11	not found	not found
7200522	1010616	HC MUD 132	8702 Summit Pines	Harris	07/06/20	12:04	RD	18:05	Public	Distribution	Well	1.90	not found	not found
7201377	1010616	HC MUD 132	7722 Twelfth Fairway	Harris	07/13/20	9:23	AH	15:30	Public	Distribution	Well	1.81	not found	not found
7201378	1010616	HC MUD 132	Woods on Fairway 16	Harris	07/13/20	9:29	AH	15:30	Public	Distribution	Well	1.45	not found	not found
7201379	1010616	HC MUD 132	8602 Pine Shores	Harris	07/13/20	9:36	AH	15:30	Public	Distribution	Well	2.09	not found	not found
7201380	1010616	HC MUD 132	8702 Summit Pines	Harris	07/13/20	9:41	AH	15:30	Public	Distribution	Well	1.13	not found	not found
7201389	1010616	HC MUD 132	7068 FM 1960 24 Fitness	Harris	07/13/20	10:40	AH	15:30	Public	Distribution	Well	2.06	not found	not found



ENGINEER'S REPORT

Date: August 20, 2020

To: Harris County MUD No. 132 Board of Directors

From: Nicholas N. Bailey, P.E.

BGE, Inc.

8. Approve Engineer's Report:

a. Annual Tank Evaluations: Update

Tank	Next	Age/Last	Comments
	Evaluation	Recoat	
WP2 welded GST	Mar-21	2011/2012	2020: Interior and exterior inspected. Consider full rehab within 2-3 years.
WP1 HPT1	Aug-20	1997/2018	2019: Exterior and interior. Good overall condition.
WP1 HPT3	Aug-20	2010/2018	2019: Exterior and interior. Good overall condition.
WP1 bolted GST	Aug-20	1996/2018	2019: Exterior and interior. Good overall condition.
WP2 HPT1	Sep-20	2014/2014	2019: Overall fair exterior condition with mild corrosion along the edges of saddles, piping and flanges. Exterior inspection only.
WP1 HPT2	Sep-20	1998/2010	2019: Exterior only. Good overall condition.
WP2 bolted GST	Sep-20	1994/Unknown	2019: Overall fair exterior condition with mild corrosion present. Exterior inspection only.
WP1 welded GST	Sep-20	2010/2010	2019: Exterior only. Fair overall condition.
WP2 HPT2	TBD	2019	Installed in October 2019

We are due to perform the annual tank inspections at both water plants later this summer.

b. Capital Improvement Projects:

A schedule for the current projects is attached.

Engineer's Report Harris County MUD No. 132 August 20, 2020 Page 2 of 4

i. Water Plant No. 2 HPT Addition: Update

The contractor has addressed all of the remaining punchlist items, including repairs to the brick fence. We are awaiting receipt of the final pay estimate.

ii. Waterline Replacement, Phase 1: ACTION ITEM

The contractor (McKinney Construction) has finished all construction work other than to isolate the old water line on Pine Echo at FM1960 in order to abandon it and remove an existing fire hydrant. They are also working on making repairs to disturbed areas in preparation for the final inspection, which we anticipate conducting in the next few weeks. We are presenting and recommending payment of Pay Estimate No. 6 in the amount of \$26,018.10 to McKinney Construction, Inc. (copy attached).

iii. Waterline Replacement, Phase 2: Update

We have received back all agency review comments and are addressing the comments. We anticipate being ready to advertise for bids in the next month or two. The scope of Phase II includes replacement of the waterlines in the Pinehurst of Atascocita Sect 2, Atascocita Villas Sect 1, Club Point at Pinehurst of Atascocita Sect 3, and Atascocita Shores Section 2 platted subdivision sections.

iv. Rehabilitation of Lift Station Nos. 2 and 3: Update

We have finished design and are starting to advertise the project for bid on Friday. We should have bid results ready for board review and approval next month. Construction will include a new electrical control panel and wet well equipment at Lift Station No. 3, per request of the Operator.

v. Storm Sewer Drainage in front of The Overlook: Update

We have combined our survey data on the private storm sewer system in front of The Overlook with the information provided by Magnaflow, to provide a complete record of the work the MUD has performed in this area. Included as a separate attachment is an updated overall exhibit of the area.

c. Golf Course Drainage: Update

Below is our list of areas of potential drainage improvements:

- 1. Drainage and slope pavement failure near wooden bridge We will evaluate and make recommendations regarding: 1) the bulkhead / weir structure adjacent to the wooden bridge; 2) raising the bridge to an elevation above the bulkhead; and 3) making repairs to the failed concrete slope paving and swale just downstream of the bridge. We have researched ownership of the utility lines in this area and put together the attached exhibit. There is one 6" steel line whose ownership we were not able to identify.
- 2. Shores Hole No. 2 We have received a proposal from Stuckey's in the amount of \$24,784.57 to remove the existing inlet, replace with a Type "E" inlet, remove the existing 12" storm pipe, and replace with a swale to drain to the inlet. For next month's meeting, we will provide a drainage exhibit showing the existing flows into this 12" storm pipe and inlet, in order to better explain the need to move forward with this project.
- 3. Intersection of 12th Fairway Ln. and 17th Green Dr. Two 48" storm sewer pipes connect to a 60" pipe. We are analyzing the storm sewer system and street elevations for overflow patterns and capacity, including in the upstream areas of the storm sewer system.
- 4. Golf Course at Spoonwood Drive and Atascocita Shore Evaluate capacity of existing storm sewer system, and consider possibility of providing berm along golf course area on west side of Spoonwood to help prevent overflow into houses to the north.
- 5. Shore Hole Nos. 4 and 5 Drainage behind homes on Kings Crown Ct.

d. Atascocita Joint Operations Board: Update

The board met on Tuesday and authorized moving forward with the 2020 WWTP rehabilitation project.

e. Development Plan Reviews: Update


I was contacted by Barry Pulaski, the owner of the shopping center at 8100 FM1960, regarding obtaining multiple water meters for the businesses in the center. He currently has one master meter, which is located at the cul-de-sac on Pines Place Drive behind the center.

Engineer's Report Harris County MUD No. 132 August 20, 2020 Page 4 of 4

f. Review and Authorize Capacity Commitments: No Updates

ACTION ITEMS:

1. Approve Pay Estimate No. 6 to McKinney Construction, Inc. for Waterline Replacement, Phase 1.





August 5, 2020

Harris County MUD No. 132 c/o Myrtle Cruz Inc 3401 Louisiana Street, Suite 400 Houston, Texas 77002

Attention: Karrie Kay

Re:

Pay Estimate No. 6
Harris County MUD 132
Waterline Replacement Phase 1
BGE Job No. 5855-00

Dear Ms. Kay:

Enclosed herewith is Pay Estimate No. 6 from McKinney Construction, Inc. for work performed on the referenced project for the period indicated. I have reviewed the quantities completed and submitted for payment, and recommend that this estimate be processed for payment. The enclosed estimate is for your further handling and processing.

Should you have any questions regarding this pay estimate, please contact me at 281-558-8700.

Sincerely,

Gary L. Goessler, PE

Project Manager, Construction Management

TBPE Registration No. F-1046

cc:

Samih Baaklini – McKinney Construction, Inc. Kathleen Ellison – Norton Rose Fulbright US LLP Jane Maher – Norton Rose Fulbright US LLP Nick Bailey, PE – BGE Kyle Adams, PE – BGE

G:\TXH\Projects\Districts\HCMUD132\5855-00_HCMUD132_WL_Rplcmt_PH1\08_Constr\07_Pay Est\PE6.doc

Waterline Replacement Phase 1

Harris County MUD No. 132

c/o Myrtle Cruz Inc

3401 Louisiana Street, Suite 400

Houston, Texas 77002

	Attention:	Kami	e Kay
Pay Estimate	No.	6	
Original Cont	ract Amount:	\$	918,247.00
Change Orde	ers:	\$	
Current Contr	ract Amount:	\$	918,247.00
Completed to	Date:	\$	886,936.00
Retainage	10%	\$	88,693.60
Balance:		\$	798,242.40
Less Previous	s Payments:	\$	772,224.30

26,018.10

Current Payment Due:

Contractor:

McKinney Construction, Inc.

1955 West McKinney Street Houston, Texas 77019

Attention:

Samih Baaklini

BGE Job No.

5855-00

Estimate Period:

06/23/20 - 07/22/20

Contract Date:

November 27, 2019

Notice to Proceed:

January 6, 2020

Contract Time:

210 Calendar Days

Time Charged:

199 Calendar Days

Approved Extensions:

0 Calendar Days

Time Remaining:

11 Calendar Days

Recommended for Approval:

Gary L. Goessler, PE

Project Manager, Construction Management

TBPE Registration No. F-1046



REVISED PROPOSAL

Inlet Replacement Pinehurst Shadows @ Tamarron Dr (Shores Pt 2)


August 20, 2020

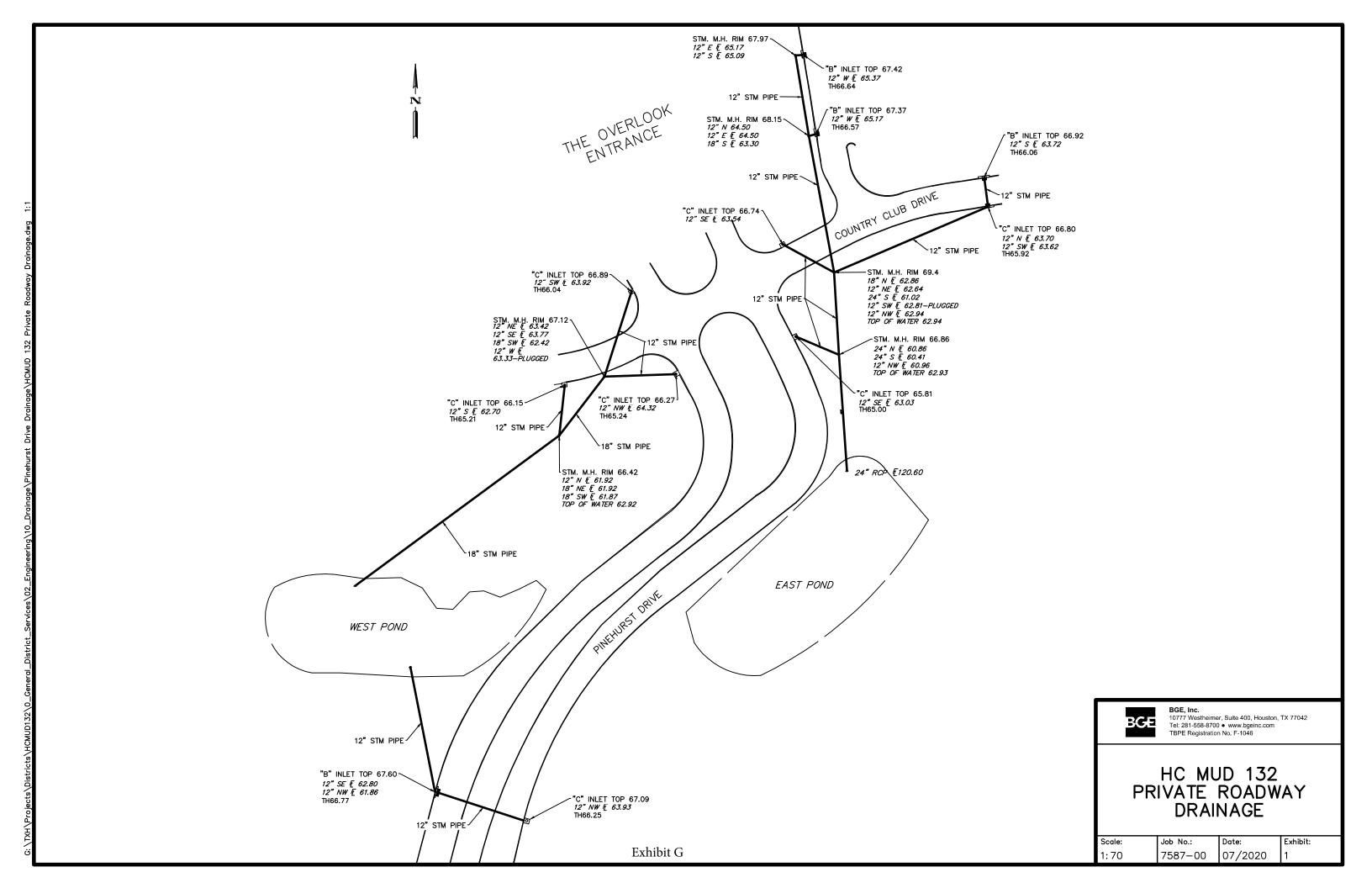
HC MUD 132 C/O: Norton Rose Fulbright 1301 McKinney St. Houston, TX 77010 – 3031		
Drainage Improvements – 1 LS @ \$24,784.57/ LS		\$24,784.57
Excavate and remove existing debris and faile	d drainage items	
Haul off site and dispose - Set aside us	sable soils and save for replaceme	ent
Demo & remove existing brick inlet structure		
Replace with 60"x60" Junction Box; re	duce to 36"x 36" with Type E Inl	et Top
Set to match existing flow line existing	g failed inlet	
Import up to 30 Tons (+/-) CSS 1.5 Sac to bed	completely around & stabilize inl	et structure
Recover pipe with existing stockpiled		
Reshape area around existing manhole to drain		
Excavate & remove existing 12" pipe - Modify	area to continue swale all the wa	ay to inlet
Based on topo provided by BGE – All e	· ·	,
Import up to 250 SY (+/-) sodded Bermuda to		ly around inlet
Overseed any other disturbed areas from acce	ss with temp seeding	
Utilize 811 Locate services prior to starting s additional pricing to move/work aroun		
	Total	\$24,784.57
	Sales Tax (Not In	ncluded) N/A
Sincerely,		
SHANE STUCKEY		
President		
EXCLUDING ACTS OF UNCONTROLLABLE WI AFTER THE JOB, WE GUARANTEE OUR *This proposal assumes ONE mobiliz: **Proposal does not include long-term watering	CLIENTS A SUCCESSFUL STAND ation, additional mobilizations at \$1,500.00*	OF GRASS
THIS PROPOSAL WILL BE HONORED BY STUCKEY		
Accepted this day of2020	TAX EXEMPT	
Firm:	Title:	_ 123NO
Signature:	Print Name:	

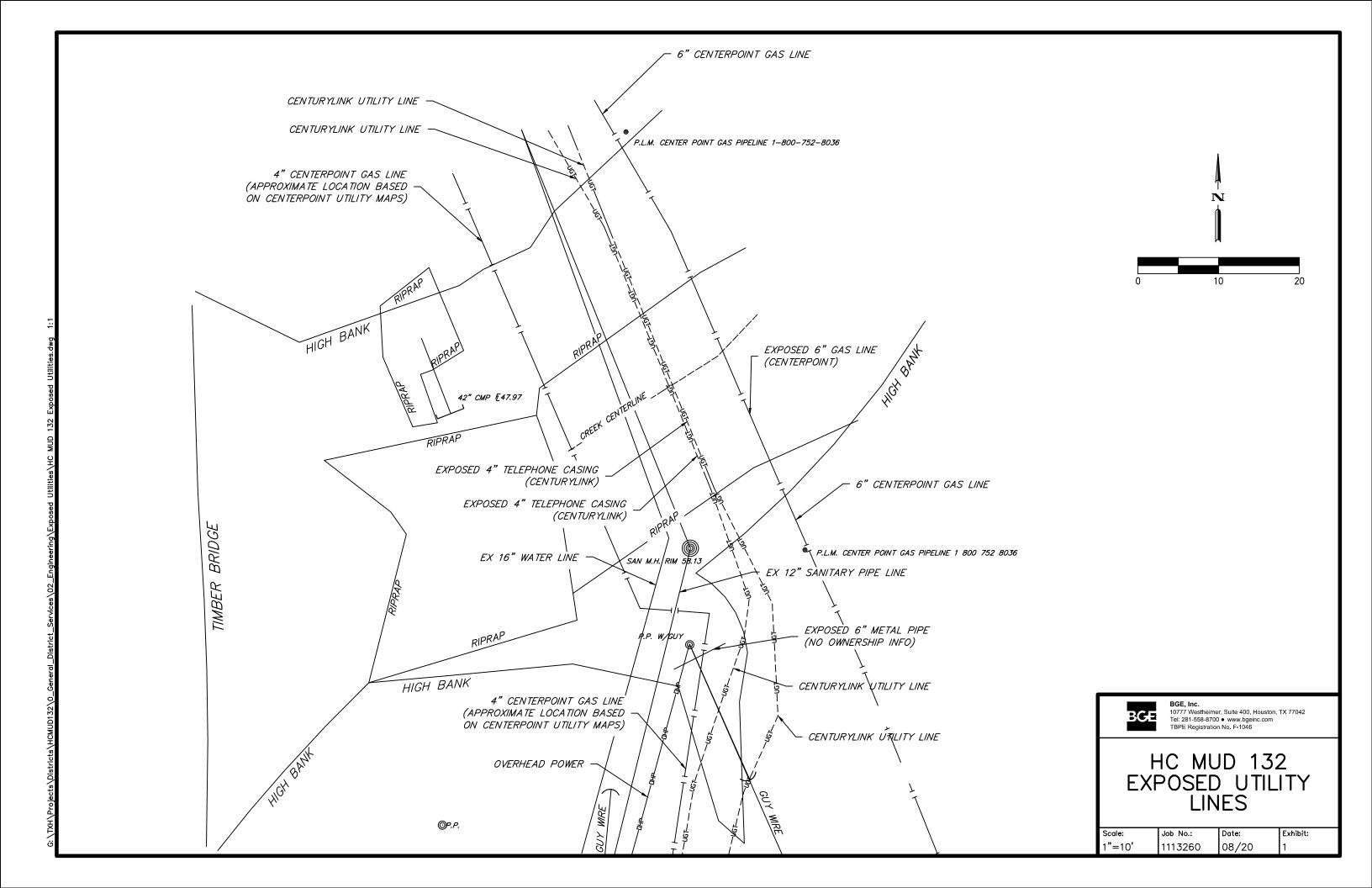
P.O. Box 1204













WEST HARRIS COUNTY REGIONAL WATER AUTHORITY

November 14, 2019

TO:

Utility Districts; the Cities of Houston and Katy, Texas; Non-District/Non-City Well Owners within the West Harris County Regional Water Authority

West Harris County Regional Water Authority (the "Authority")

RE:

FROM:

Notice of Fee Increase and Transition to Authority Invoicing as part of the

Automated Meter Reading ("AMR") System Implementation

At the Authority's Board of Directors meeting held on November 13, 2019, at 20111 Saums Road, Katy, Texas 77449, the Authority adopted increased fees in order to fund the massive water supply projects that are needed to meet the Harris Galveston Subsidence District ("HGSD") groundwater reduction regulations and to avoid the \$9.24 per 1,000 gallons fine that the HGSD imposes for non-compliance. The HGSD regulations require reduction of groundwater pumpage in our area to no more than 40% of the total water demand by 2025 and no more than 20% of the total water demand by 2035.

The water supply projects required to achieve compliance with these HGSD regulations include design and construction of: (i) the 320 million gallon per day Northeast Water Purification Plant expansion at Lake Houston in northeast Harris County, (ii) the approximately 40 mile long Surface Water Supply Project transmission line to transport water from Lake Houston to the Authority, and (iii) the approximate 75 miles of internal distribution lines to be constructed within the boundaries of the Authority to deliver this water.

Effective January 1, 2020, the Groundwater Reduction Plan Fee will be \$3.20 per 1,000 gallons of groundwater pumped and the Surface Water Fee will be \$3.60 per 1,000 gallons of water delivered by the Authority. These new fees correspondingly increase the Imported Water Fee.

Effective January 1, 2020, monthly self-reporting will no longer be required for water usage after January 1, 2020. At that time, the Authority will begin reading surface water/well meters through the Authority's AMR System (or manually if necessary) and will send monthly invoices of the fees due the Authority based upon such meter readings. For water usage before January 1, 2020, please continue to self-report your water usage

819703 Exhibit H

online at the Authority's website (oprs.whcrwa.com), and make payment for fees due as required by the Authority's Amended Rate Order.

Effective January 1, 2020, if the well owner is not part of the AMR program, the Authority will have to read the well meter manually and will pass through the \$150 fee per well meter charged by its operator to the well owner. The manual meter reading fee will be charged if the owner has not provided the written right-of-entry agreement for the installation of the AMR device by January 1, 2020 (or, for new wells, within three months of the date such well becomes operational). Other fees, charges, or other amounts due to the Authority will also be invoiced by the Authority as appropriate after January 1, 2020.

If you have not already provided a right-of-entry, are uncertain of the status of a right-of-entry, or have any other questions regarding the AMR System, please contact the Authority's Program Manager, Melinda Silva at (713) 527-6427.

From: Crystal Kirby [mailto:ckirby@trailofthelakesmud.com]

Sent: Friday, July 24, 2020 1:14 PM

To: Ellison, Kathleen < <u>kathleen.ellison@nortonrosefulbright.com</u>>

Subject: FW: WHCRWA Fee

Hello Kathleen,

I'm a director on the Trail of The Lakes MUD board in Humble, which falls under the West Harris County Reginal Water Authority. The residents in our district, and others, have been negatively impacted by the increased authority fee imposed by WHCRWA in January.

I sent the attached letter to their board asking them to either lower or suspend the current rate in an effort to ease the financial burden many families are currently facing. I'm contacting you in hopes that Harris County MUD 132 will join me in this quest! There's power in numbers, and I would like us to work together for the betterment of our residents.

Please pass my email along to the board. Feel free to use my letter as a template to contact the WHCRWA board, or give me a call if you'd like to discuss further.

Thank you for your time.

Regards,

CK

Sent from Mail for Windows 10

West Harris County Regional Water Authority c/o Alia Vinson Allen Boone Humphries Robinson, LLP 3200 Southwest Freeway, Suite 2600 Houston, Texas 77027

RE: WHCRWA Fee

Dear Board of Directors:

Hello, my name is Crystal Kirby and I serve on the MUD board of Trail of the Lakes MUD in Humble. At the height of the COVID-19 pandemic, our board decided to suspended disconnects and associated fees prior to being asked by any local governmental agency. We quickly recognized the financial disadvantage this unprecedented pandemic had placed on so many America families, including many in our own district. Therefore, we didn't want to further burden our residents with having to choose between feeding their families and/or keeping necessary utilities running in their homes. Which brings me to the purpose of my letter to you.

Many of our residents have noticed a drastic increase in the WHCRWA fee over the past several months. I understand a rate increase went into effect in January of this year. However, this was prior to the nationwide crisis we are currently dealing with. The authority fee on my June bill was five times higher than in March, which resulted in my bill doubling in price. Considering everything that's going on, coupled with the financial crisis many families are dealing with, what is the agency willing to do to help elevate further hardship? I implore you to either reduce the rate back to what it was in 2019 or temporarily suspend it altogether for a few months. This will directly help to ease the burden on many households which fall under your authority.

While I understand and applaud the efforts of the agency. I don't see the necessity in causing additional financial distress on families already heavily impacted by this crisis. Please take my request under consideration at your next board meeting, and I look forward to hearing of your decision.

Regards,

CK

Crystal Kirby
Director, Trail of the Lakes MUD
ckirby@trailofthelakesmud.com
713-539-1464